K-10 West Leg

Lawrence City Council

September 1, 2015

PROJECT #:

10-23 KA-3634-01





Agenda

- 1. Welcome/Introductions
- 2. Overview of 2 Access Alternatives
- 3. Traffic/Safety
- 4. Access Locations
- 5. Next Steps

Introductions

Overview of 2 Access Alternatives

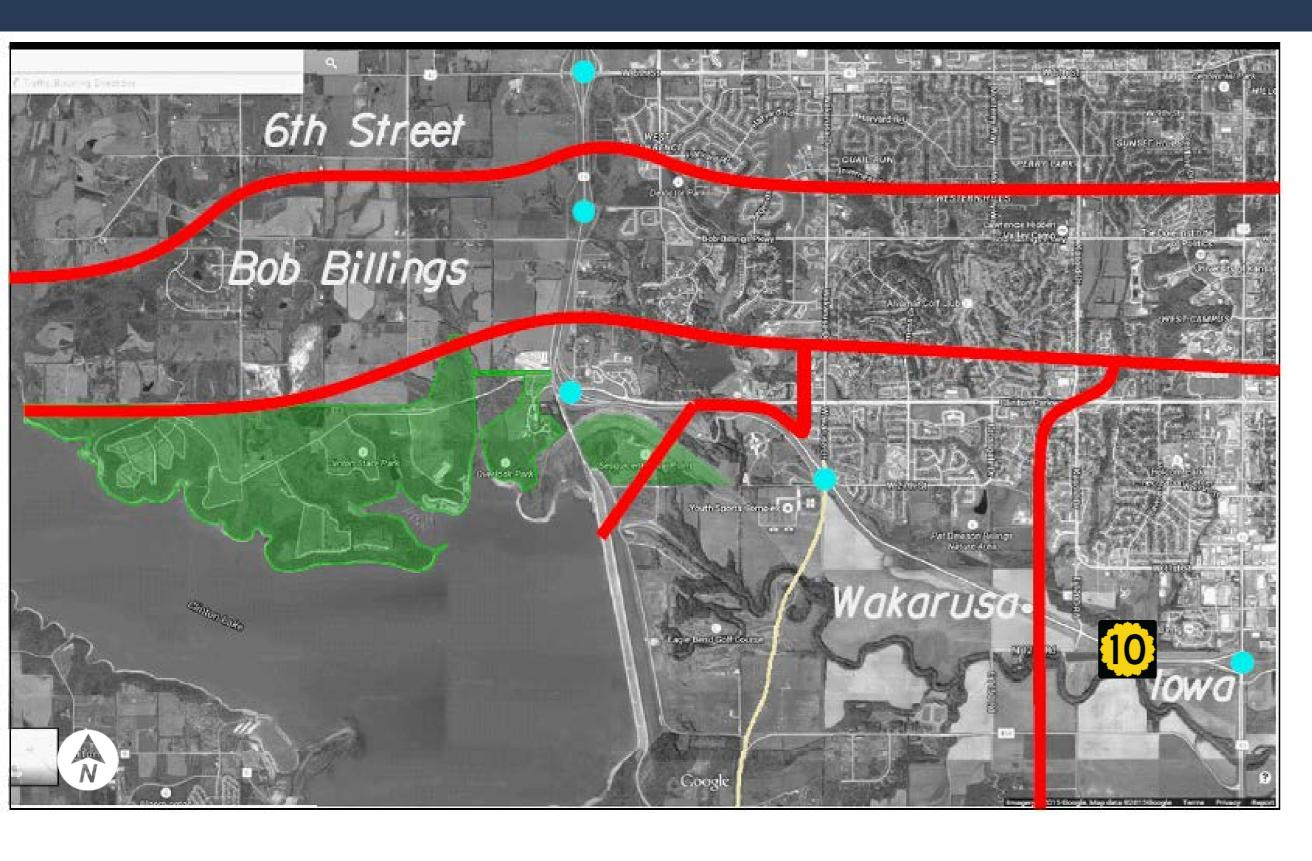
Lecompton Access - No Clinton Pkwy access

Farmer's Turnpike Access - Clinton Pkwy access

Traffic Safety

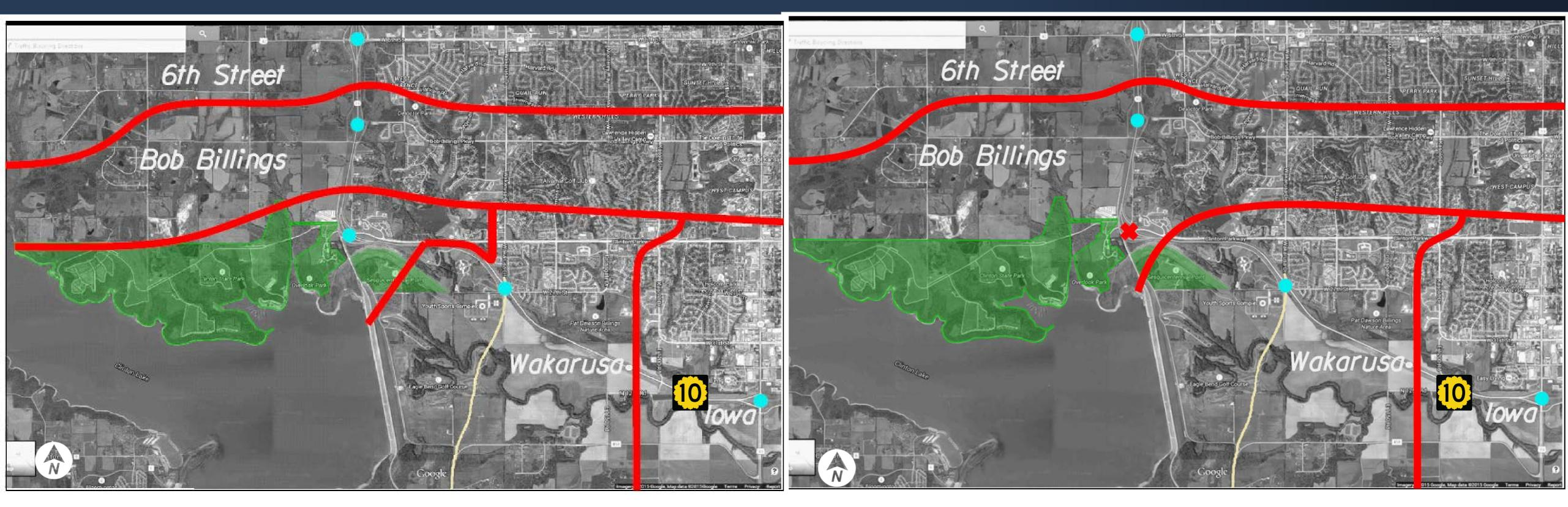
- 1. Travel Sheds
- 2. Mainline and Intersection Traffic Operations
- 3. Safety

TRAFFIC/SAFETY



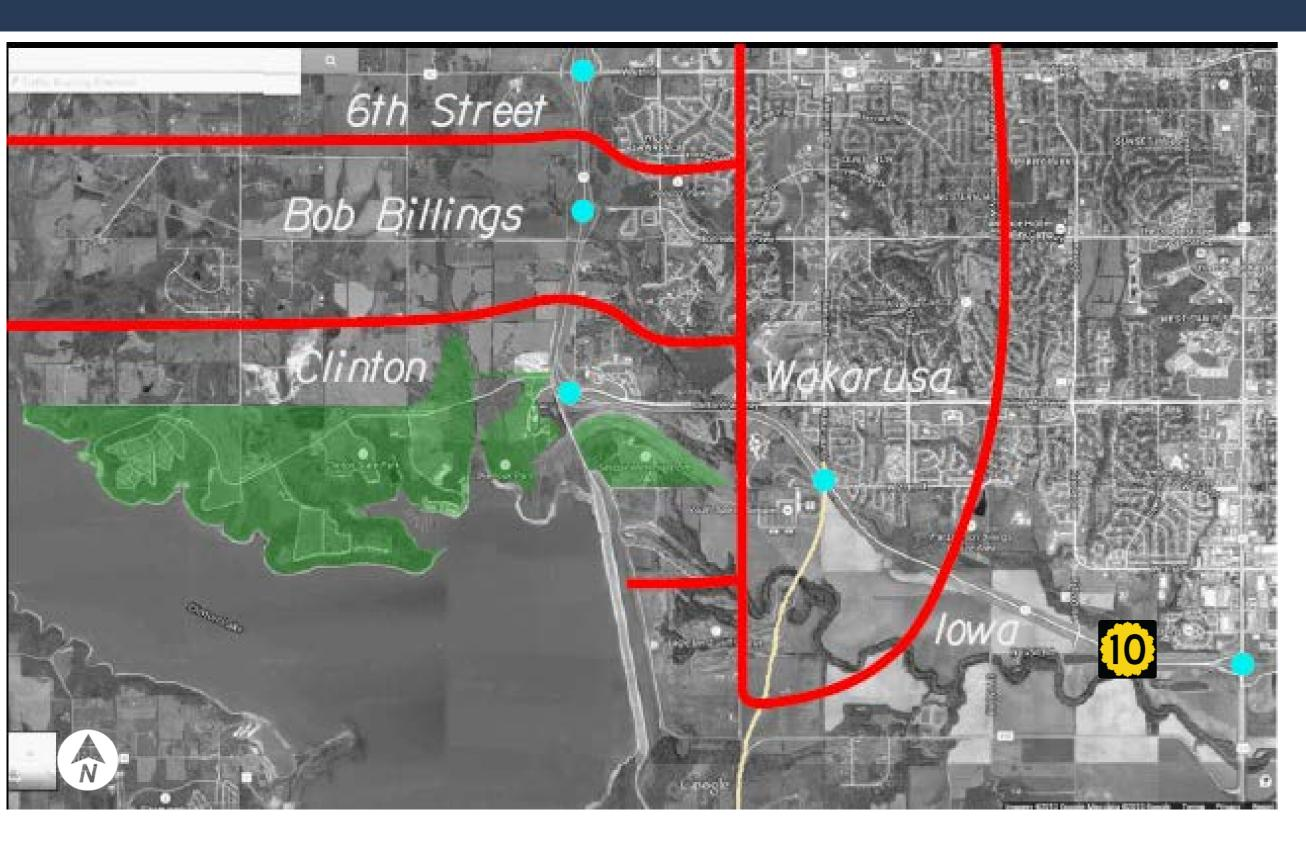
Travel Shed to Topeka

TRAFFIC/SAFETY



Travel Shed to Topeka

TRAFFIC/SAFETY

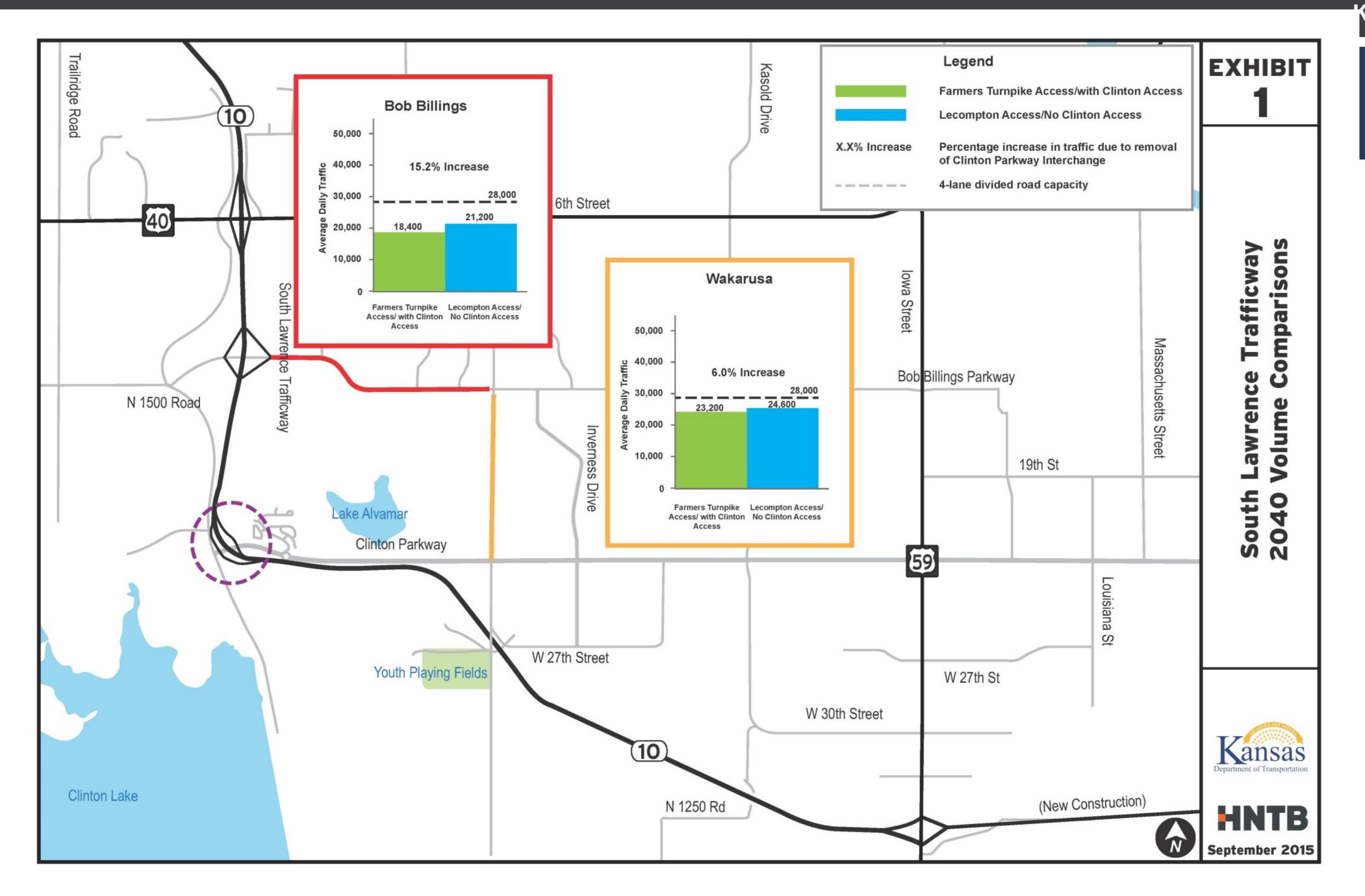


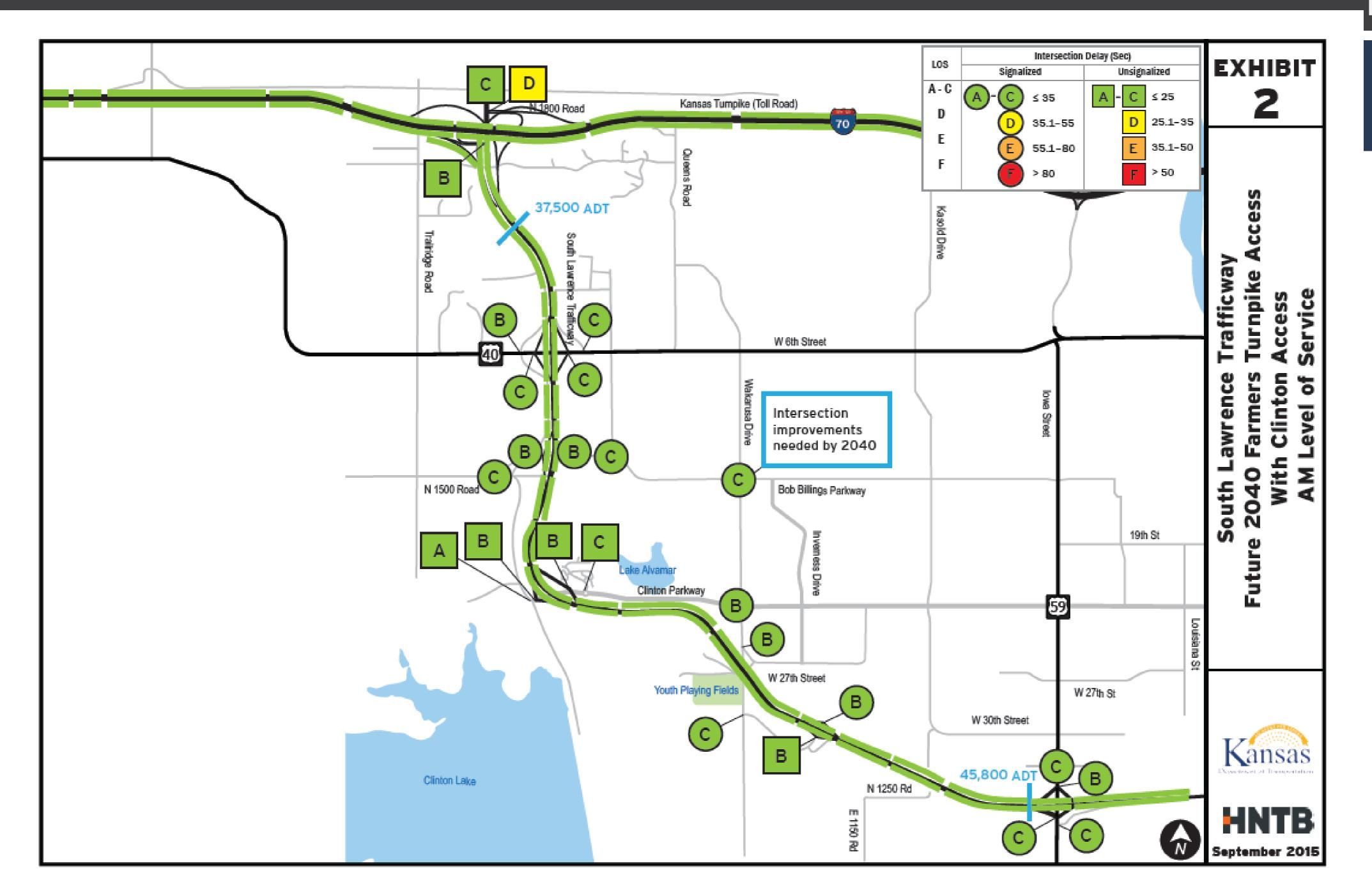
Travel Shed to Olathe

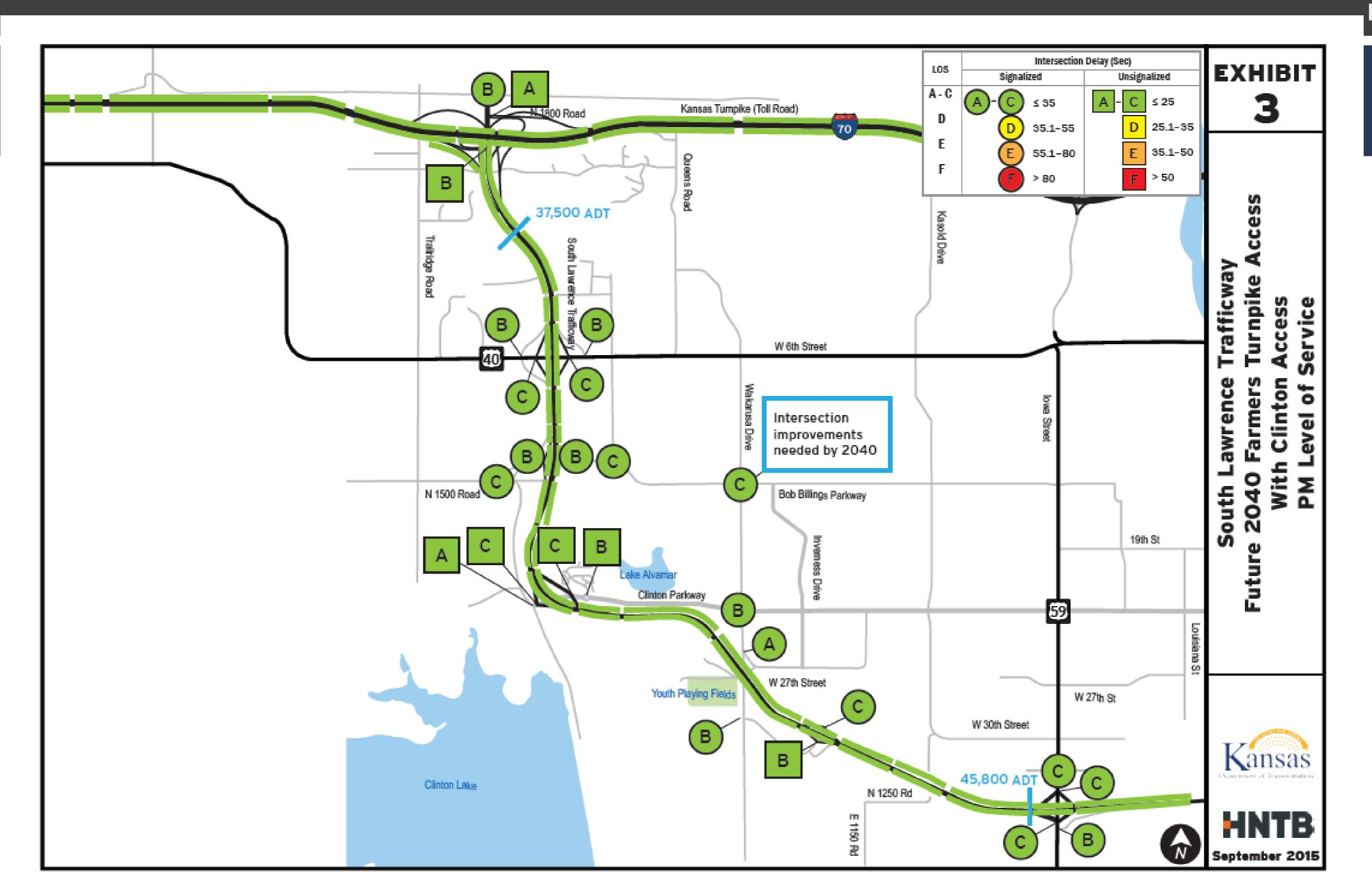
TRAFFIC/SAFETY

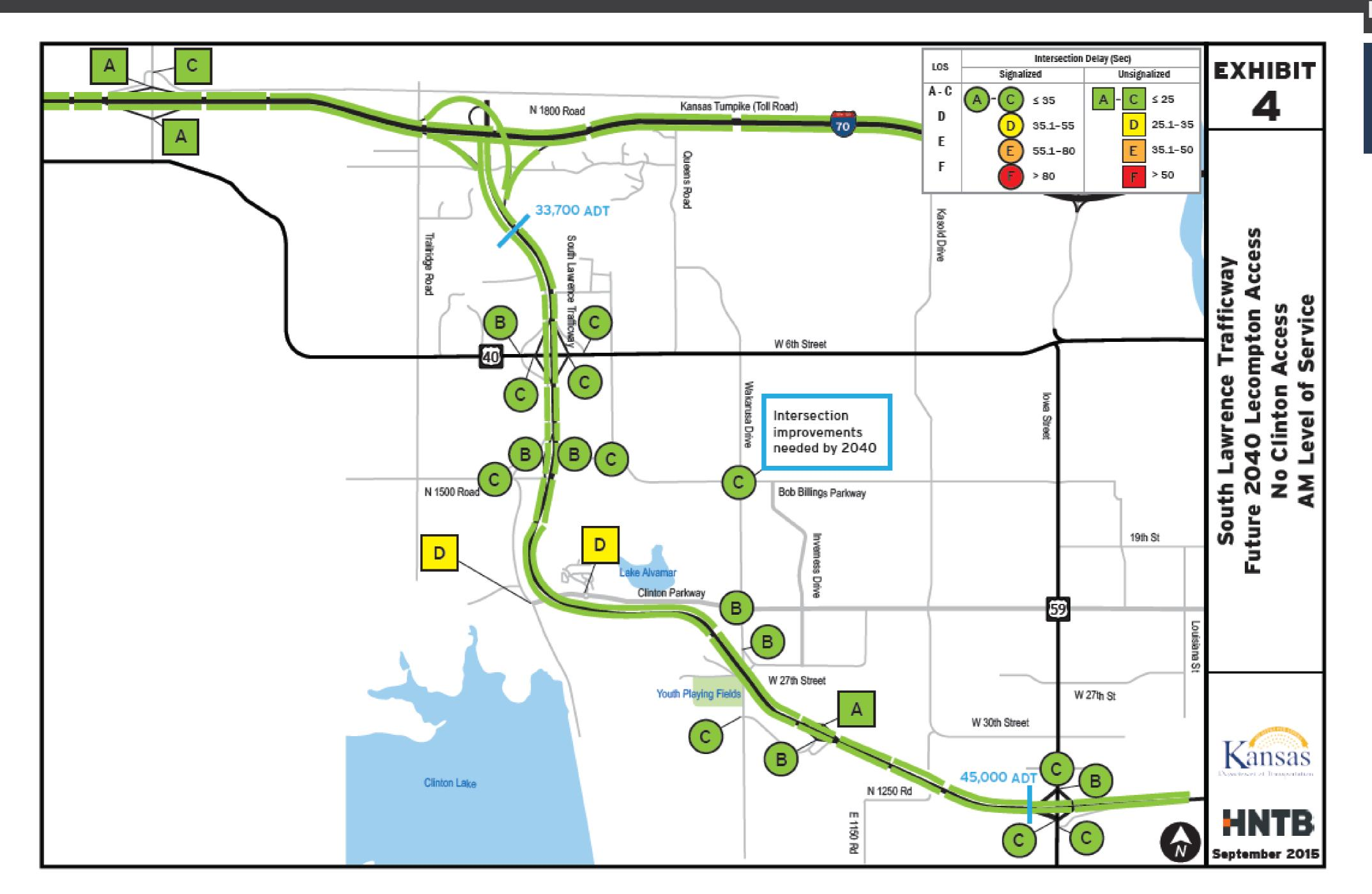


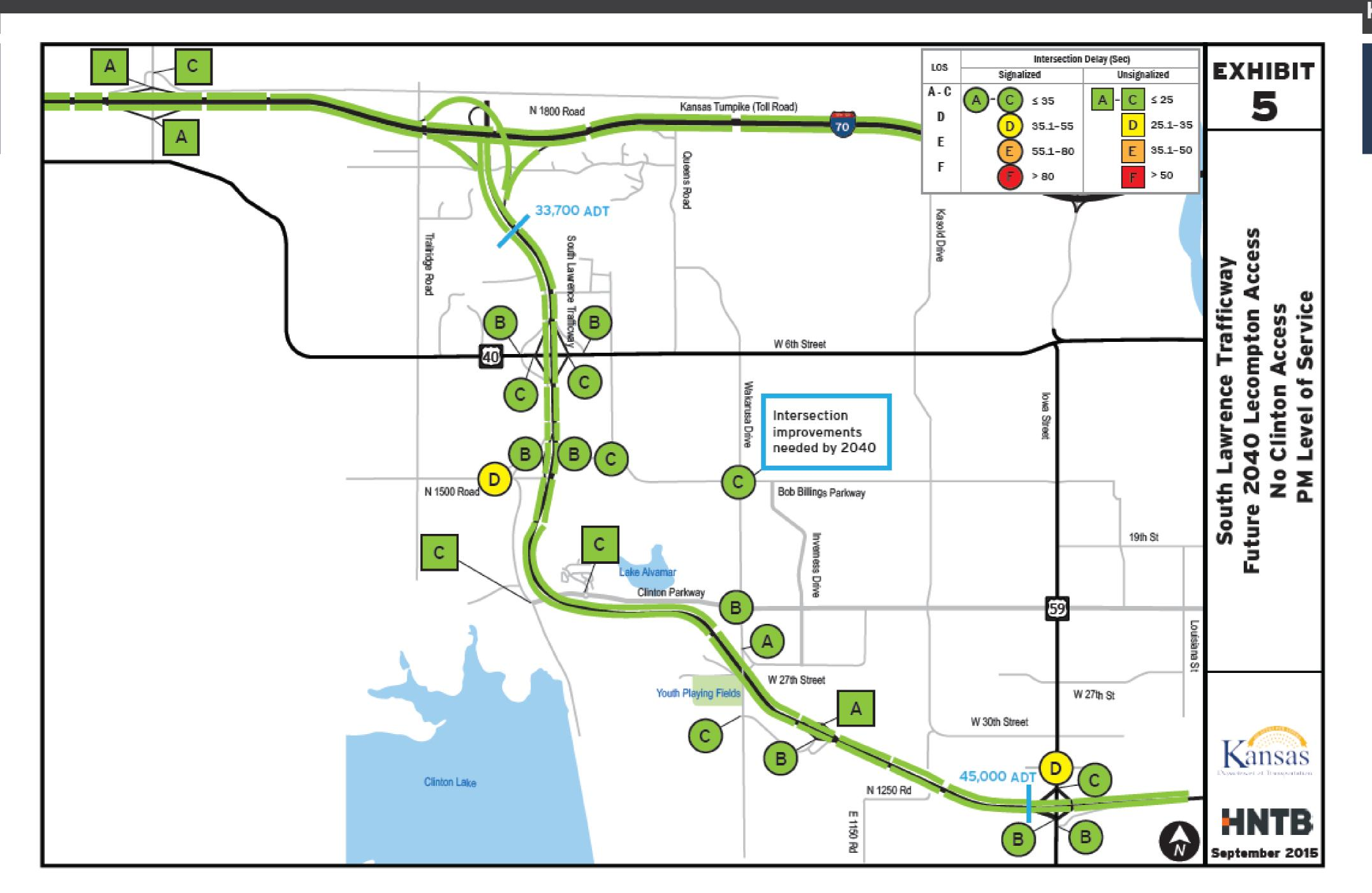
Travel Shed to Olathe











Safety

I-70 and SLT Predicted Future Crashes			
	Percent Change of 2040 Predicted Crashes		
	No-Build vs. New Lecompton Access Alt.	No-Build vs. Farmers Turnpike Access Alt.	New Lecompton Access Alt. vs. Farmers Turnpike Access Alt.
Fatal	-21.1%	-5.9%	19.3%
Injury	-31.2%	-18.1%	19.0%
PDO	-19.4%	-3.7%	19.5%
Total	-23.6%	-8.7%	19.4%

Note: Highway Safety Manual

Access

- 1. Farmer's Turnpike
- 2. Clinton Parkway
- 3. Wakarusa / 27th Street / Wakarusa Access
- 4. Kasold Drive

Farmer's Turnpike

- System Interchange at K-10/I-70
- Lecompton Road Interchange and K-10/I-70 Interchange
 - Increased safety
 - More efficient operations
 - Less costly, complex interchange
 - Convenient access to Lecompton & Kansas River crossing
 - Expandability in the future
- K-10/I-70/Farmer's Turnpike Interchange
 - Maintains K-10/Farmer's Turnpike direct access



Clinton Parkway

- Traffic/Safety
 - One of the lowest volume interchanges now and in the future
 - Merge/Diverge in curve decreased safety
- Constraints emergency spillway, residential development, major utilities
- Frontage Road (Dam Road to Bob Billings)
 - Interchange Maintenance of Traffic (MOT) during Construction
 - Underpass Local street connectivity & MOT
- Shared use path may require re-routing through residential development
- Cost/Benefit
 - Interchange higher cost for lower benefit



Wakarusa /27th Street/Wakarusa Access Interchange

- Proposed new Wakarusa Access Interchange
 - Plan with Original EIS (1990)
 - Intersection geometry
 - Constraints
- 27th Street Access
- Shared Use Path Access
- Youth Sports Complex Access
- Future Growth
- Wetlands Impact



Kasold Drive

- Long Range Transportation Plan
 - Kasold Drive access/connectivity eliminated
- Floodway/Floodplain
 - Yankee Tank and Wakarusa River floodway crossings
- Traffic/Safety
 - Low traffic volume
- Cost/Benefit
 - High cost for low benefit to build K-10 over Kasold Drive



Wrap up

Next Steps

- Public Officials Meetings this week
- Identify Preferred Alternative Mid to Late September
- Technical Advisory Group Meeting Early October
- Public Information Open House Mid to Late October
- Document Preferred Alternative Late Fall

K-10 West Leg South Lawrence Trafficway

DATE:

September 1, 2015

PROJECT #:

10-23 KA-3634-01

