

NINTH & NEW HAMPSHIRE REDEVELOPMENT DISTRICT NORTH PROJECT AREA REDEVELOPMENT PROJECT PLAN January 27, 2014

RECEIVED

IAN 28 14

CITY CLERK LAWRENCE, KS

Summary of Exhibits

Exhibit A: Resolutions No. 6967 and 6968 (Public Notice of Hearing and Recognition that

Project is located in Enterprise Zone)

Exhibit B: Illustration of TIF District Area

Exhibit C: Ordinance No. 8728 (Removal of South Project Area from Existing TIF District)

Exhibit D: Ordinance No. 8768 (Approval of Formation of New Ninth & New Hampshire

TIF District)

Exhibit E: Illustration and Description of TIF Project Buildings and Structures

Exhibit F: Map and Legal Description of North Project Area

Exhibit G: Pre-Design Public and Private Infrastructure Construction Cost Estimates

Exhibit H: Feasibility Study

Exhibit I: Douglas County Resolution Committing Sales Tax Increment for County Sales

Tax Share

Exhibit J: Letter from Springsted Incorporated summarizing updates to Feasibility Study

North Project Area Redevelopment Project Plan

This Redevelopment Project Plan (the "Plan") is the "redevelopment project plan" required by K.S.A. 12-1772(a) for the Ninth & New Hampshire Redevelopment District (the "TIF District"). The District contains two separate project areas, the South Project Area (the "South Project Area") and the North Project Area. This Plan pertains to the North Project Area. The redevelopment project for the North Project Area (the "North Project") consists of a one hundred fourteen unit apartment complex, retail and office space, a drive-through banking facility, and underground parking garage, located at the northeast corner of Ninth & New Hampshire in downtown Lawrence, Kansas.

This Plan describes how the North Project will utilize tax increment financing ("**TIF**") to finance or reimburse "redevelopment project costs" incurred during the redevelopment of the North Project, as such costs are defined in K.S.A. 12-1770 et seq. (the "**TIF Act**"). This Plan is intended to be the basis for a redevelopment agreement (the "**Redevelopment Agreement**") between the 100 East 9th Street, LLC, the Developer of the North Project (the "**Developer**") and the City of Lawrence, Kansas (the "**City**") for the North Project.

I. PROCEDURAL HISTORY AND GENERAL INFORMATION

On March 13, 2012, the City and 900 New Hampshire, LLC, the developer for the South Project, executed a Funding Agreement between 900 New Hampshire, LLC, and the City of Lawrence to finance the costs of a feasibility study and the City's attorney's fees.

On June 19, 2012, the City Commission approved Resolution 6967 (the "**Resolution**"), which scheduled a public hearing on July 24, 2012 to consider the formation of a TIF District for the Project Area, defined below. At this same meeting, the City Commission also approved Resolution 6968 making a finding that the proposed redevelopment district lies within an Enterprise Zone. A copy of both Resolutions are attached to and incorporated in this plan as **Exhibit A**. The Resolutions were published as required by the TIF Act.

The TIF District is an area generally bounded on the south by 10th Street, on the west by New Hampshire Street, on the east by the alleyway the runs in between the block between New Hampshire Street and Rhode Island Street, and on the north by the boundary between the City owned parking lot located mid-block between New Hampshire Street and Rhode Island Street. There is a small portion of the new TIF District located to the east of the alleyway that runs north and south, and a small portion of the TIF District that runs north of the City owned parking lot that is an area owned by the City but which water line improvements may be required to be made. A map of the proposed TIF district is attached as **Exhibit B**.

As noted above, the TIF District is further divided into the "South Project Area" and the "North Project Area." The two project areas are generally divided north and south by Ninth Street. The South Project and North Project Areas are shown on the attached map (**Exhibit B**).

The South Project Area was previously located in an existing TIF District formed as part of the Downtown 2000 TIF District. The Downtown 2000 TIF District was established by Ordinance No. 7127 and adopted on August 3, 1999. In accordance with Kansas statues K.S.A. 12-1770 et. seq. (the "Act"), the City is authorized to establish redevelopment districts within a defined area of the City. In accordance with this same Act, the City is authorized to remove an area from an existing district. On June 26, 2012, the City approved on first reading an ordinance, Number 8728, to remove the South Project Area from the existing TIF District. A copy of the ordinance approving the removal of the South Project Area from the existing TIF District is attached as **Exhibit C**.

On July 24, 2012, the City Commission held and closed a public hearing to consider the formation of the TIF District. The Ordinance was passed on second reading on August 7, 2012. The term "**TIF District**" refers to the real property generally shown on **Exhibit B**, and as legally described in the Ordinance. The Ordinance is attached to and incorporated in this Plan as **Exhibit D**. The Ordinance included a description of the district plan and found that the TIF District was an eligible area, all in accordance with the TIF Act.

On August 29, 2012, the Douglas County Commission approved Resolution 12-33 to commit its share of the County-wide sales tax increment. This resolution is included at $\underline{\mathbf{Exhibit}}$ $\underline{\mathbf{I}}$.

II. PROJECT BUILDINGS, FACILITIES, AND IMPROVEMENTS

The "North Project Area" consists of all improvements generally described below and illustrated in **Exhibit E**, attached to and, by reference, incorporated in this Plan. The North Project area consists of the future site of apartment, related mixed-use structure, and the public right-of-ways along portions of New Hampshire Street. Each of the above-referenced properties and right-of-ways will be improved in some manner in connection with the Project. A map and legal description of the North Project Area is attached hereto as **Exhibit F**.

A. <u>Buildings and Structures.</u>

The new building will be a multi-use structure consisting of approximately one hundred and fourteen apartments, office and apartment clubhouse space on the ground floor, and a drive-through banking facility. The structure will consist of approximately 200,802 gross square feet, including the underground parking garage space.

In addition to street parking, the Project also includes an underground parking structure facility consisting of approximately 100 parking spaces. The underground parking structure and related site improvements will cost approximately \$5.6 million.

Although the Developer projects that the ground floor space will be used for the bank drive-through facility, apartment clubhouse, and office uses, it is possible (but unlikely) that some of the office uses might be later converted to retail uses, and generate some retail sales tax

for the TIF District. Thus, the Project has been included in the TIF District but no retail sales have been projected to be generated by the North Project in the analysis prepared by Springsted Incorporated (discussed below).

B. Infrastructure Improvements.

The North Project will also include various public infrastructure improvements. The following are the planned public infrastructure improvements to be constructed in connection with the North Project, as described on the preliminary cost estimates attached to and, by reference, incorporated in this Plan as **Exhibit G**:

- Alleyway improvements in the alley located between New Hampshire Street and Rhode Island Street;
- Reconfiguration of the parking spaces located along New Hampshire Street to create angled parking spaces;
- Sidewalk and pedestrian crossing improvements along Ninth Street;
- Grading and site preparation within the public right of way
- Landscaping and plantings, benches, lighting, decorations, and similar amenities;
- Public restrooms for the Farmer's market use; and
- Water and sanitary and storm improvements.

C. Construction of Project Improvements.

The construction of the public and private infrastructure improvements described above will occur simultaneously with the construction of the North Project. Consequently, there must be close cooperation and coordination between the construction of those improvements, especially with respect to timing and the efficient use of machinery on-site. The Developer will finance and construct the public and private improvements, subject to normal city approval and specifications as part of the construction. Occupancy of the apartments and mixed-use project shall not occur until substantial completion of the public improvements.

III. SUMMARY OF NORTH NINTH STREET FEASIBILITY STUDY

Pursuant to the Funding Agreement approved by the City Commission and dated March 13, 2012, the City retained Springsted Incorporated to perform the feasibility study required by the TIF Act. A copy of the North Project Mixed Use Development Need for Assistance Analysis dated June 26, 2012 (the "Feasibility Study") is attached to and, by reference, incorporated in this Plan as Exhibit H. The Feasibility Study concludes that the North Project without assistance is not feasible, and would not be undertaken without the requested assistance. This TIF District is anticipated to be a "pay as you go" TIF District with the Developer paying upfront all infrastructure costs related to the North Project.

V. PROPOSED FINANCING METHODS

Tax increment financing will be used to finance or reimburse redevelopment project costs as follows:

- 1. Subject to the TIF Cap described in paragraph 5 below, actual site improvement costs and parking structure costs will be eligible for reimbursement to the fullest extent permitted by Kansas law. The TIF Cap does not include interest. However, interest is agreed to be repaid at the Actual Rate of Borrowed Funds (as defined below) but no more than the WSJ Prime Rate plus 3% as published at the time of the Redevelopment Agreement or the time permanent financing is in place as long as that is within two years of the signing of the Redevelopment Agreement, The "Actual Rate of Borrowed Funds" means the interest rate being paid by the Developer on its industrial revenue bond obligation for the North Project, or if refinanced or financed by other means, its first mortgage loan obligation for the North Project. The Actual Rate of Borrowed Funds shall be submitted by the Developer to the City in the form of an affidavit from the Developer.
- 2. The following funds will be collected for a period of twenty (20) years from the date the ordinance approving the Plan is published in the official City newspaper and held in accordance with the TIF Act:
 - a. All incremental real property taxes assessed in the North Project Area during the term of the North Project;
 - All incremental real property taxes assessed on the remaining portions of the TIF
 District, to the extent the increases in real property taxes are caused by the
 improvements described in this Plan or other activities that do not constitute a
 new project;
 - c. Any increases in real property taxes caused by a new project will not be included in the TIF fund without the City's approval; and
 - d. All City and County sales taxes paid in the TIF District during the term of the North Project (although as noted above the Developer does not anticipate retail users in the first floor of the building, and does not anticipate that any retail sales will be generated by the North Project).
- 3. The Developer has elected to utilize the direct reimbursement method, and will privately finance all public and private improvements described in this Plan.
- 4. The City shall have the right to inspect such public improvements for compliance with the City Code, etc.
- 5. To the extent that the TIF Fund has available tax increment, the City shall reimburse all of the Developer's eligible expenses until all such expenses have been reimbursed, or

twenty (20) years, whichever first occurs. Notwithstanding the previous sentence, there shall be a limitation on the reimbursement of the Developer's eligible expenditures (the "TIF Cap"), as follows;

- 6. Except to reimburse the City's expenses as described in paragraph 7., below, all tax increment shall be available to reimburse up to \$4,750,000 of the Developer's redevelopment project costs (the "Cap Amount"). The Cap Amount shall not include interest costs that the Developer is also entitled to recover. The method of reimbursement of interest is more fully described in paragraph V. 1 and the Redevelopment Agreement.
- 7. Eligible expenses incurred by the Developer prior to the formation of the District shall be eligible for reimbursement.
- 8. The City will be entitled to reimbursement for all of the City's actual and adequately documented expenses, including the City's reasonable attorneys' fees. Such fees shall be excluded from the TIF Cap.
- 9. The Developer will be entitled to reimbursement for all of the Developer's actual and adequately documented expenses, including the Developer's reasonable attorneys' fees, as outlined in this plan.

All revenues from an additional one percent (1%) sales tax charged by the North Project pursuant to a Transportation Development District (the "TDD") affecting a portion of the North Project Area will be held in the appropriate account in accordance with K.S.A. 12-17,140 et seq (as noted above, at this time the Developer does not anticipate that there will be retail uses on the first floor, and accordingly does not anticipate that there will be any additional retail sales taxes generated by the North Project).

VI. RELOCATION PLAN

Since the developer and related entities own all of the property in the North Project Area, no relocation will be necessary in connection with the North Project.

VII. CONCLUSION

The North Project will create approximately 200,802 square feet of new development in Lawrence, which will generate primarily increased real estate taxes during the twenty (20) year lifespan of the North Project. There will be approximately \$5.6 million in redevelopment project costs (TIF), not including interest, required to construct the North Project. Direct reimbursement from the TIF fund will reimburse redevelopment project costs to the extent tax increment is available, subject to the TIF Cap of \$4.75 million plus interest, specified in paragraph V.6. The balance of any unpaid redevelopment project costs associated with the North Project will be paid for by Developer.

RESOLUTION NO. 6967

A RESOLUTION OF THE GOVERNING BODY OF THE CITY OF LAWRENCE, KANSAS ESTABLISHING THE DATE AND TIME OF A PUBLIC HEARING REGARDING THE ESTABLISHMENT OF A REDEVELOPMENT DISTRICT PURSUANT TO K.S.A. 12-1770 ET SEQ.

BE IT RESOLVED BY THE GOVERNING BODY OF THE CITY OF LAWRENCE, KANSAS:

Section 1. The City of Lawrence, Kansas (the "City") is considering the establishment of a redevelopment district pursuant to K.S.A. 12-1770 et seg., as amended (the "Act").

Section 2. Notice is hereby given that a public hearing will be held by the City to consider establishment of a redevelopment district on July 24, 2012 in the Commission Meeting Room located in City Hall, 6 East 6th Street, commencing at 6:35 p.m. or as soon thereafter as the public hearing may be held.

Section 3. The proposed redevelopment district is bounded on the north by 8th Street, on the east generally by the alley between New Hampshire and Rhode Island, on the south by 10th Street, and on the west generally by New Hampshire. A map of the redevelopment district is attached hereto as **Exhibit A**. The boundaries of the redevelopment district are legally described as shown on **Exhibit B** hereto.

Section 4. The district plan for the proposed redevelopment district provides for the redevelopment district to include two project areas, which are depicted on the map attached hereto as **Exhibit A**. The buildings and facilities to be constructed within each project area within the redevelopment district are generally described as follows:

North Project Area

Planned mixed-use apartment and banking center with between 90 to 120 apartment units and bank and apartment amenity space located on the first floor with an underground parking facility, and related public and private infrastructure.

South Project Area

Planned mixed-use 81 unit hotel with retail space and hotel lobby on the first floor, underground parking and related public and private infrastructure.

This area will also include a proposed project related to the Lawrence Arts Center, an Arts Commons space. This Arts Commons is intended to serve as a public arts space, managed and curated by the Arts Center, featuring a park-like setting and perhaps a built structure. This space would be located on the Salvation Army tract located directly south of the Arts Center. The space could be a venue for public art exhibitions, theatrical productions, music, film and art-making activities. The green space would also provide space for children attending the arts-based preschool and other educational programs the opportunity to work and play outside. The building, paid for and constructed by the Arts Center through a future capital campaign could help define the public green space and add classroom, preschool, studio and exhibition space. The project includes funding for site acquisition and preparation.

Section 5. A description and map of the proposed redevelopment district are available for inspection and copying in the offices of the City Clerk, City Hall, 6 East 6th Street, Lawrence, Kansas, Monday through Friday (other than holidays) between 8:00 a.m. and 5:00 p.m.

Section 6. The Governing Body will consider the findings necessary for the establishment of a redevelopment district after conclusion of the public hearing.

Section 7. The City Clerk is hereby authorized and directed to publish this resolution once in the official city newspaper not less than one week or more than two weeks preceding July 24, 2012, the date set for the public hearing. The City Clerk is also authorized and directed to mail a copy of this resolution via certified mail, return receipt requested to the board of county commissioners, the board of education of any school district levying taxes on property within the proposed redevelopment district, and to each owner and occupant of land within the proposed redevelopment district, not more than 10 days following the date of the adoption of this Resolution.

Section 8. This Resolution shall become effective upon its adoption by the Governing Body.

ADOPTED by the Governing Body on June 19th, 2012.

SIGNED by the Mayor on June 19th, 2012.

APPROVED:

Robert J. Schumm, Mayor

ATTE&T:

Jonathan Douglass, City Clerk

EXHIBIT A MAP OF PROPOSED REDEVELOPMENT DISTRICT

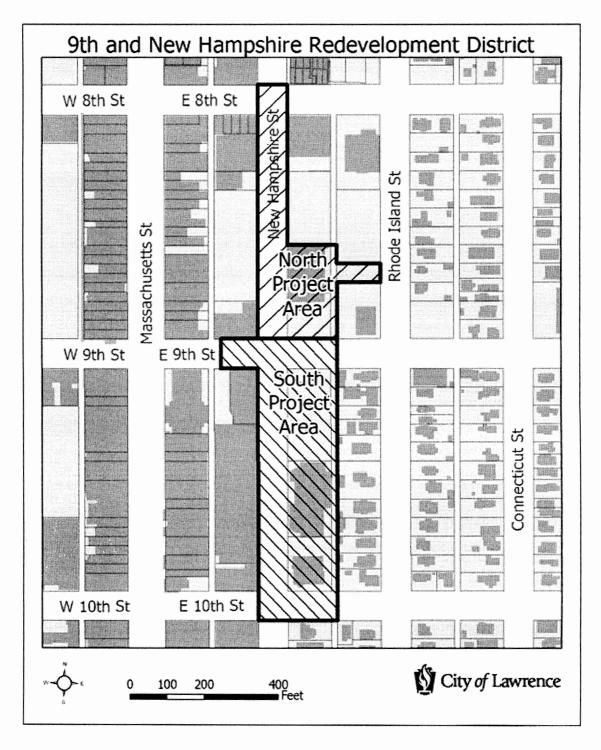


EXHIBIT B

LEGAL DESCRIPTION OF PROPOSED REDEVELOPMENT DISTRICT

North Project Area

Lots 60, 62, 64, 66, and 68 New Hampshire Street, and Lot 61 Rhode Island Street, City of Lawrence, Douglas County, Kansas and adjacent right-of-way of alley to the east, and adjacent right-of-way of New Hampshire Street to the west and extending north from northern boundary of the project area through the 8th Street intersection.

South Project Area

Lots 70, 72, 74, 76, 78, 80, 82, 84, 86, 88, 90, and 92 New Hampshire Street, City of Lawrence, Douglas County, Kansas, and adjacent right-of-way of alley to the east, adjacent right-of-way of 9th Street to the north, extending approximately 100 feet west from the 9th and New Hampshire Street intersection, and adjacent right-of-way of New Hampshire Street to the west, extending south from 9th Street through the 10th Street intersection.

RESOLUTION NO. 6968

A RESOLUTION OF THE GOVERNING BODY OF THE CITY OF LAWRENCE, KANSAS MAKING CERTAIN FINDINGS AND DECLARATIONS REGARDING CERTAIN PROPERTY WITHIN THE CITY LIMITS.

WHEREAS, it is desirable and in the public interest that the City make surveys and prepare plans in order to undertake and carry out redevelopment in that area proposed as a redevelopment district situated in the City which is delineated on the map attached hereto as **Exhibit A**, which is attached to and made a part of this Resolution, and legally described in **Exhibit B**, which is attached to and made a part of this Resolution; and

WHEREAS, the area as depicted in Exhibit A and Exhibit B is part of an enterprise zone since such area was part of the area of the City designated as an enterprise zone prior to July 1, 1992 by resolution of the City pursuant to K.S.A. 12-17,107 through 12-17,113 prior to its repeal and the conservation, development or redevelopment of such area is necessary to promote the general and economic welfare of the City.

NOW THEREFORE BE IT RESOLVED BY THE GOVERNING BODY OF THE CITY OF LAWRENCE, KANSAS:

Section 1. The Governing Body finds that the area described in **Exhibits A and B** attached hereto was part of the area of the City designated as an enterprise zone prior to July 1, 1992 by resolution of the City pursuant to K.S.A. 12-17,107 through 12-17,113 prior to its repeal.

Section 2. The redevelopment of the area described in **Exhibits A and B** attached hereto is necessary for the general and economic welfare of the City, and that the undertaking by the City of surveys and plans for a redevelopment district in the proposed area is hereby approved.

ADOPTED by the Governing Body on June 19th, 2012.

SIGNED by the Mayor on June 19th, 2012.

APPROVED:

Robert J. Schumm, Mayor

ATTEST:

Jonathan Douglass, City Clerk

EXHIBIT A

MAP OF PROPOSED REDEVELOPMENT DISTRICT

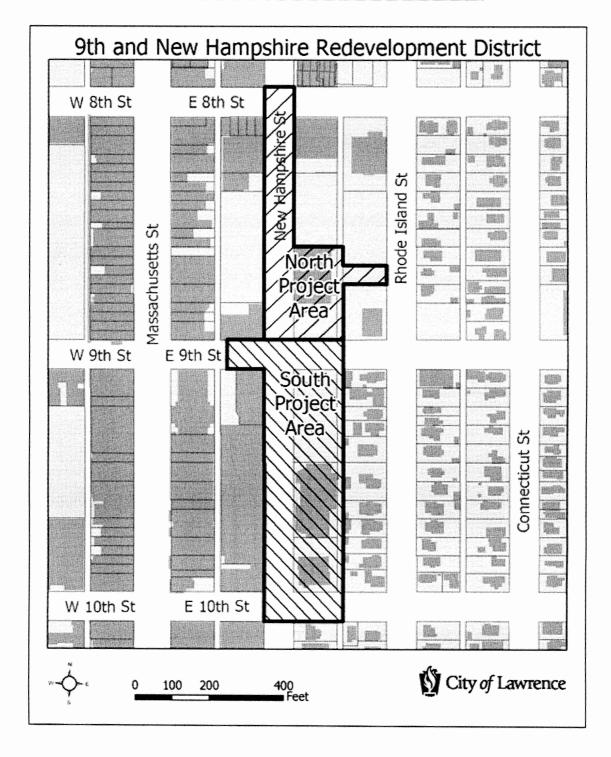


EXHIBIT B

LEGAL DESCRIPTION OF PROPOSED REDEVELOPMENT DISTRICT

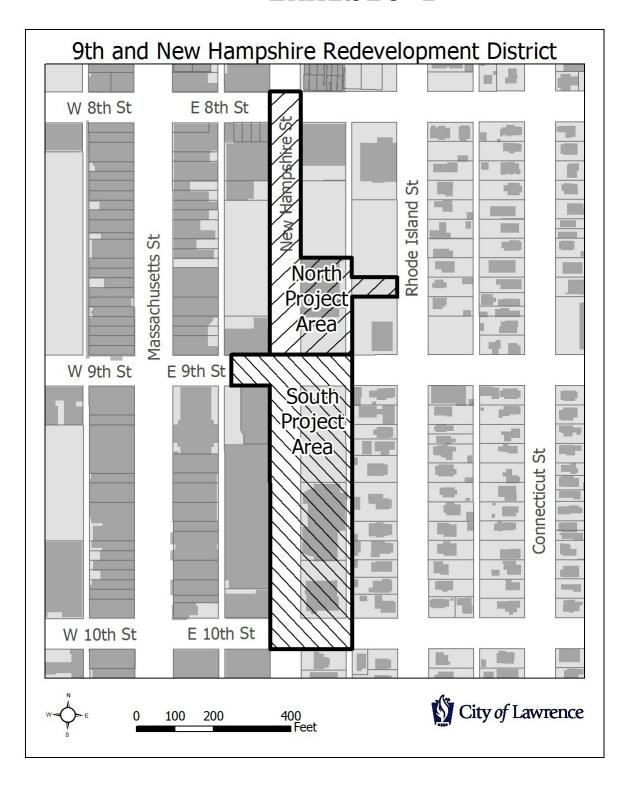
North Project Area

Lots 60, 62, 64, 66, and 68 New Hampshire Street, and Lot 61 Rhode Island Street, City of Lawrence, Douglas County, Kansas and adjacent right-of-way of alley to the east, and adjacent right-of-way of New Hampshire Street to the west and extending north from northern boundary of the project area through the 8th Street intersection.

South Project Area

Lots 70, 72, 74, 76, 78, 80, 82, 84, 86, 88, 90, and 92 New Hampshire Street, City of Lawrence, Douglas County, Kansas, and adjacent right-of-way of alley to the east, adjacent right-of-way of 9th Street to the north, extending approximately 100 feet west from the 9th and New Hampshire Street intersection, and adjacent right-of-way of New Hampshire Street to the west, extending south from 9th Street through the 10th Street intersection.

Exhibit B



ORDINANCE NO. 8728

AN ORDINANCE OF THE GOVERNING BODY OF THE CITY OF LAWRENCE, KANSAS MAKING FINDINGS AND REMOVING CERTAIN PROPERTY FROM THE REDEVELOPMENT DISTRICT PURSUANT TO K.S.A. 12-1770 ET SEQ., AND AMENDMENTS THERETO (900 NEW HAMPSHIRE).

WHEREAS, pursuant to the provisions of K.S.A. 12-1770 et seq., as amended (the "Act"), the City of Lawrence, Kansas (the "City") is authorized to establish redevelopment districts within a defined area of the City which is an "eligible area" as said term is defined in the Act; and

WHEREAS, pursuant to the Act and Ordinance No. 7127 adopted on August 3, 1999, the governing body established a redevelopment district in City (the "Redevelopment District") consisting of both the East and West Side of New Hampshire Street from 9th Street to 10th; and

WHEREAS, pursuant to the Act and Ordinance No. 7207 adopted on April 11, 2000, the governing body approved a redevelopment plan (the "Redevelopment Plan") for the Redevelopment District; and

WHEREAS, pursuant to the Act the City desires to remove certain property from the Redevelopment District and has prepared a feasibility study (the "Feasibility Study") that shows that the tax increment revenue from the resulting Redevelopment District is expected to be sufficient to pay the redevelopment project costs under the Redevelopment Plan; and

WHEREAS, the City desires to remove the property shown on Exhibit A and legally described on Exhibit B from the Redevelopment District;

NOW, THEREFORE, BE IT ORDAINED BY THE GOVERNING BODY OF THE CITY OF LAWRENCE, KANSAS:

Section 1. The Governing Body hereby finds that the Feasibility Study presented to the Governing Body satisfies the provisions of K.S.A. 2010 Supp. 12-1771(i)." of the Act.

Section 2. The Governing Body hereby removes the property legally described on **Exhibit B** from the Redevelopment District.

Section 3. The City Clerk is directed to give notice to the Douglas County Clerk and Appraiser to revise the base year assessed valuation of the Redevelopment District in accordance with the Act.

Section 4. This Ordinance shall take effect and be in force from and after its passage by the Governing Body, and its publication once in the official City newspaper.

PASSED by the governing body of the City on July 24th, 2012 and **APPROVED AND SIGNED** by the Mayor.

APPROVED:

Robert J. Schumm, Mayor

ATTEST:

Jonathan Douglass, City Clerk

EXHIBIT A

MAP OF REMOVED PROPERTY FROM REDEVELOPMENT DISTRICT

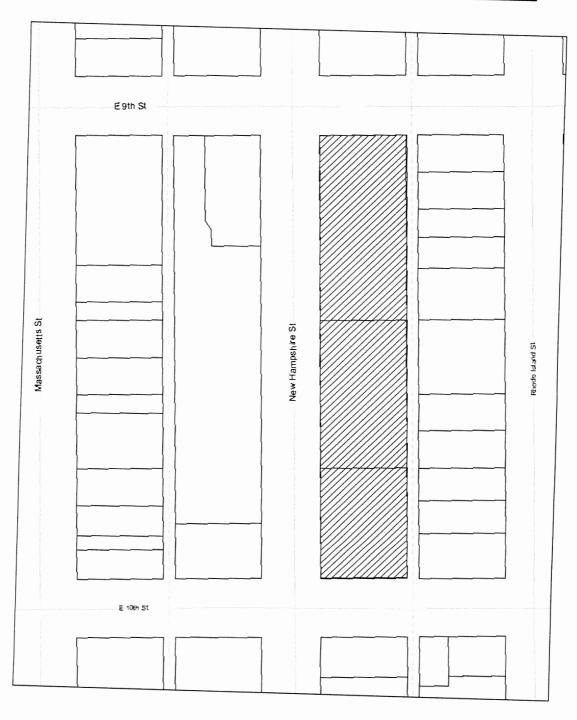


EXHIBIT B

LEGAL DESCRIPTION OF REMOVED PROPERTY FROM REDEVELOPMENT

DISTRICT

Lots 70, 72, 74, 76, 78, 80, 82, 84, 86, 88, 90, and 92 New Hampshire Street, City of Lawrence, Douglas County, Kansas, and adjacent right-of-way of alley to the east, and adjacent right-of-way of 9th Street to the north and adjacent right-of-way of New Hampshire Street to the west

ORDINANCE NO. 8768

AN ORDINANCE OF THE GOVERNING BODY OF THE CITY OF LAWRENCE, KANSAS MAKING FINDINGS AND ESTABLISHING A REDEVELOPMENT DISTRICT PURSUANT TO K.S.A. 12-1770 ET SEQ., AND AMENDMENTS THERETO.

WHEREAS, pursuant to the provisions of K.S.A. 12-1770 et seq., as amended (the "Act"), the City of Lawrence, Kansas (the "City") is authorized to establish redevelopment districts within a defined area of the City which is found by the City to be an "enterprise zone" as defined in the Act, and is therefore an "eligible area" as said term is defined in the Act; and

WHEREAS, the Governing Body adopted Resolution No. 6967 on June 19, 2012 calling for a public hearing considering the establishment of a redevelopment district to be held by the Governing Body on July 24, 2012; and

WHEREAS, the Governing Body adopted Resolution No. 6968 making a finding that the area of the proposed Redevelopment District as hereinafter described was properly designated as an enterprise zone prior to July 1, 1992 by resolution of the City pursuant to K.S.A. 12-17,107 through 12-17,113 prior to its repeal; and

WHEREAS, notice of the public hearing was given as required by the Act, except that the Douglas County Commission and the Board of Education of USD #497 have each waived the required notice to them under the Act; and

WHEREAS, the public hearing was held on July 24, 2012 and closed on the same day; and

NOW, THEREFORE, BE IT ORDAINED BY THE GOVERNING BODY OF THE CITY OF LAWRENCE, KANSAS:

SECTION 1. The Governing Body hereby finds that the real property described in **Exhibits A and B** (the "Redevelopment District") attached hereto is an eligible area for being designated as a redevelopment district pursuant to the Act because the real property was found by the governing body to have been designated as an enterprise zone prior to July 1, 1992 by resolution of the City pursuant to K.S.A. 12-17,107 through 12-17,113 prior to its repeal.

SECTION 2. The Governing Body hereby finds that the conservation, development or redevelopment of the Redevelopment District is necessary to promote the general and economic welfare of the City.

SECTION 3. The Governing Body hereby establishes the Redevelopment District, which shall include two project areas as depicted on the map attached hereto as **Exhibit A**. The district plan is hereby approved, and consists of buildings and facilities to be constructed within each project area, generally described as follows:

North Project Area

Planned mixed-use apartment and banking center with between 90 to 120 apartment units and bank and apartment amenity space located on the first floor with an underground parking facility, and related public and private infrastructure.

South Project Area

Planned mixed-use 81 unit hotel with retail space and hotel lobby on the first floor, underground parking and related public and private infrastructure.

This area will also include a proposed project related to the Lawrence Arts Center, an Arts Commons space. This Arts Commons is intended to serve as a public arts space, managed and curated by the Arts Center, featuring a park-like setting and perhaps a built structure. This space would be located on the Salvation Army tract located directly south of the Arts Center. The space could be a venue for public art exhibitions, theatrical productions, music, film and art-making activities. The green space would also provide space for children attending the arts-based preschool and other educational programs the opportunity to work and play outside. The building, paid for and constructed by the Arts Center through a future capital campaign could help define the public green space and add classroom, preschool, studio and exhibition space. The project includes funding for site acquisition and preparation.

SECTION 4. If any section, clause, sentence, or phrase of this ordinance is found to be unconstitutional or is otherwise held invalid by any court of competent jurisdiction, it shall not affect the validity of any remaining parts of this ordinance.

SECTION 5. This Ordinance shall take effect and be in force from and after its passage and publication as provided by law.

PASSED by the Governing Body this 7th day of August, 2012.

SIGNED by the Mayor this 7th day of August, 2012.

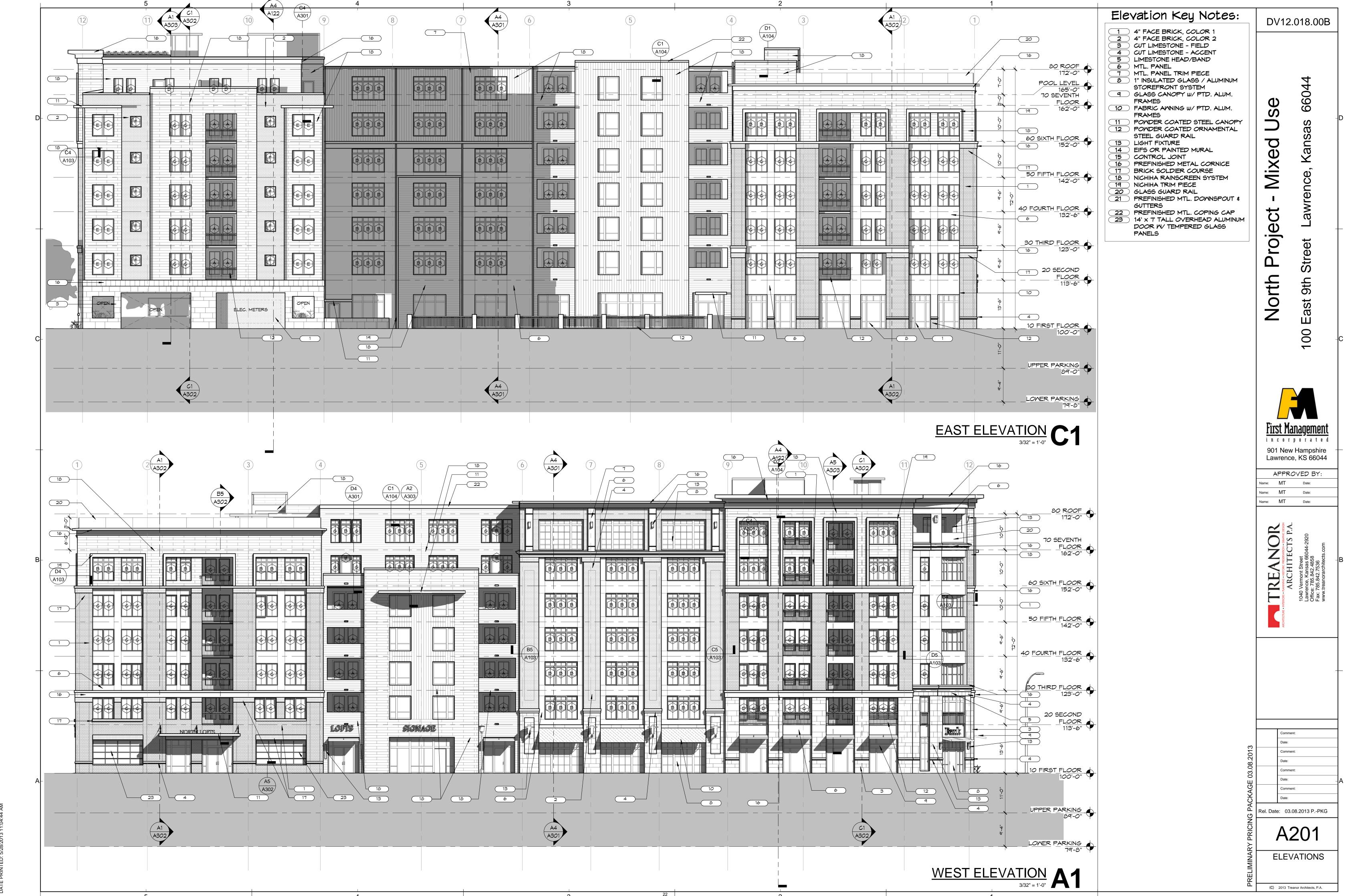
APPROVED

Robert J. Schumm, Mayor

ATTEST:

Jonathan M. Douglass, City Clerk







DV12.018.00B

66044

Kansas

awrence,

Street

9th

East

100

North Project - Mixed Use

TREADOR PRESERVATION OF THE CORP.

ARCHITECTURE - INTERIORS - PLANNING - HISTORIC PRESERVATION - GALAHC DESIGN

ARCHITECTURE - INTERIORS - PLANNING - HISTORIC PRESERVATION - GALAHC DESIGN

ARCHITECTURE - INTERIORS - PLANNING - HISTORIC PRESERVATION - GALAHC DESIGN

AND DATE:

Name: ML Date:

AND Date:

And Date:

And Date:

And Date:

Office: 785.842.4858

Fax: 785.842.7536

wwww.treanorarchitects.com

<u>First Management</u>

| Comment: | Date: | Date: | Comment: | Date: | Date:

Comment:

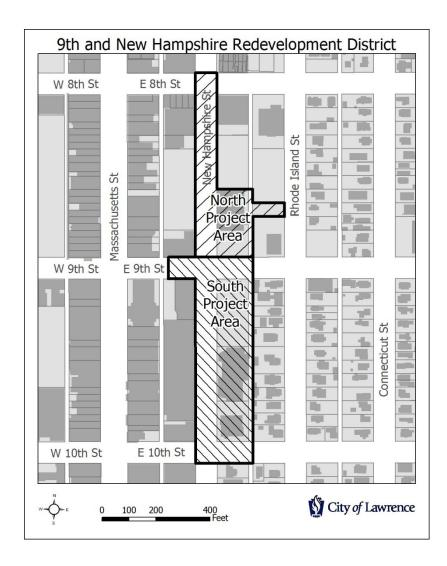
Date:

Rel. Date: 03.08.2013 P.-PKG

A202

A202
ELEVATIONS

(C) 2013 Treanor Architects, P.A.



North project area legal description:

Lots 60, 62, 64, 66, and 68 New Hampshire Street, and Lot 61 Rhode Island Street, City of Lawrence, Douglas County, Kansas and adjacent right-of-way of alley to the east, and adjacent right-of-way of New Hampshire Street to the west and extending north from northern boundary of the project area through the 8th Street intersection.

Parking Garage Expenses			
Item #	Description	Exhibit G (Est Amount)	
	General Conditions	\$302,408.40	
1	Less: General Conditions allocted to Site Improvement costs	\$74,900.00	
'	Net General Conditions Cost Allocated to Parking Garage	\$227,508.40	
2	Underground Concrete Structure	\$2,283,401.00	
3	Excavation	\$658,450.00	
4	(2) Overhead Doors w/Access Control System	\$30,000.00	
5	Electrical Distribution to Space	\$71,007.00	
6	Heat/Vent	\$238,753.35	
7	Steel Beams/Stairs/Misc.	\$0.00	
8	Elevator/Stops - 3 elevators	\$50,000.00	
9	Dry Sprinkler system	\$0.00	
10	Parking Garage Signage	\$5,000.00	
11	Sealant and Caulking	\$65,000.00	
	Subtotal	\$3,629,119.75	
12	2% Cont.	\$72,582.40	
13	5% OH&P	\$181,455.99	
14	5% Arch.	\$181,455.99	
15	Engineering	\$0.00	
	Code (actal Dandsing Communication	¢4.004.044.40	

Sub-total - Parking Garage Costs

\$4,064,614.12

Site Improvement Expenses		
Line #	Description	Exhibit G (Est Amount)
16	Permit Cost	\$40,000.00
17	Bond Costs	\$8,500.00
18	Insurance	\$1,750.00
19	Project Manager	\$1,500.00
20	Superintendent	\$4,750.00
21	Assistant Superintendent	\$3,000.00
22	Dumpsters	\$5,000.00
23	Job Site Sign	\$2,500.00
24	Layout	\$7,900.00
	Sub-total - General Conditions	\$74,900.00
25	Street Lights	\$0.00
26	Landscaping	\$20,000.00
27	Paving	\$39,660.00
28	Site Utilities - includes water main est.	\$254,500.00
29	Safety - Barricades and Traffic Control	\$17,000.00
30	Fencing	\$20,000.00
31	Equipment	\$0.00
32	Engineering	\$10,000.00
33	Phase II	\$1,500.00
34	Westar Fees	\$90,000.00
35	Wastewater Fees (1.5", 1.5", 1.5", 2",3")	\$70,000.00
36	Meter Fees, (1.5", 1.5", 1.5", 2",3")	\$35,000.00
37	Shoring	\$532,000.00
38	Ninth and New Hampshire Intersection Improvements	\$105,000.00
	Subtotal	\$1,269,560.00
39	2% Cont.	\$25,391.20
40	5% OH&P	\$63,478.00
41	5% Arch.	\$63,478.00

Sub-total - Site Improvements

\$1,421,907.20

Professional Services Expenses		
Line #	Description	Exhibit G (Est Amount)
42	Professional Services (Legal, feasibility study, etc.)	\$150,000.00

Total Parking Costs (from above)
Total Site Improvement Costs (from above)
Professional Services (from above)
,

\$4,064,614.12 \$1,421,907.20 \$150,000.00

•

\$5,636,521.32

TOTAL







Redevelopment Project Financial Feasibility Study

For the 9th and New Hampshire Redevelopment District

City of Lawrence, Kansas

Final June 27, 2012

Table of Contents

1	OVERVIEW	1
2	GENERAL DESCRIPTION OF TAX INCREMENT	4
3	PROJECT DESCRIPTIONS	5
4	PROJECTED REVENUES (BENEFITS)	7
5	PROJECTED EXPENDITURES (COSTS)	.10
6	CONCLUSIONS	.12
EX	HIBIT I	.14
EXHIBIT II15		
FΧ	FYHIRIT III 23	

Mission Statement

Springsted provides high quality, independent financial and management advisory services to public and non-profit organizations, and works with them in the long-term process of building their communities on a fiscally sound and well-managed basis.

Overview 1

1. Overview

Statutory Basis and Process

Sections 12-1770 through 12-1780 of the Kansas Statutes ("the Act") provide a means for cities to finance public development and redevelopment costs with incremental real estate taxes and other revenues. The purpose of the Act is to "promote, stimulate and develop the general and economic welfare of the State of Kansas and its communities and to assist in the development and redevelopment of eligible areas within and without a city thereby promoting the general welfare of the citizens of this state..."

A city may exercise the powers conferred under the Act provided that the governing body of the city has adopted a resolution finding that the specific area sought to be developed or redeveloped is an "eligible area" under the Act. In addition, the city must find that the conservation, development or redevelopment of such an area is necessary to promote the general economic welfare of the city.

The proposed redevelopment district boundaries are irregular and extend along the east side of New Hampshire Street from East 10thth Street on the South to 8th Street on the North. A map of the redevelopment district is attached hereto as Exhibit I. The district plan for the proposed redevelopment district provides for the redevelopment district to include two project areas, the North and South project areas, which are depicted on the map attached hereto as Exhibit I, the two projects fully encompass the boundaries of the Redevelopment District.

Proposed for development in the South Project Area, is the construction of a four-story mixed-use hotel, commercial, and apartment building with corresponding site improvements, and an underground parking structure. The building is proposed to include approximately 81-hotel units, 8 apartments, and 7,021 square feet of first floor retail space, and a 4,578 square foot restaurant located on the building's roof. The related site improvement costs include; street lights, landscaping, paving, site utilities and utility fees associated with the development. The underground parking structure is proposed to include approximately 114 spaces.

Proposed for development in the North Project Area, is the construction of a seven-story mixed-use commercial and apartment building, with corresponding site improvements, and an underground parking structure. The building is proposed to include approximately 114 rental apartment units, 11,500 square feet of commercial/retail space, and an 11,000 square foot clubhouse space. Site improvements are proposed to be completed in conjunction with the development, though the specific costs are estimates at this point in time. The underground parking structure is proposed to include approximately 120 parking spaces.

Overview

On October 2, 2012, the governing body will open the Public Hearing to receive comment regarding the establishment of the Redevelopment District ("the District," see Exhibit I), adoption of the Ordinance No.____ occurred on _____. The general comprehensive plan for the District identifies the potential redevelopment project areas located within the District and the suitability of each such area for redevelopment (see below).

One or more redevelopment projects may be undertaken within each district. The Act requires all projects to be completed within 20 years from the date of the approval of a project plan, with the exception of environmental investigation and remediation projects which must be completed within 20 years from the date the City enters into a consent decree with the Kansas Department of Health and Environment or the U.S. Environmental Protection Agency.

For each redevelopment project undertaken within the District, a project plan ("the Project Plan") must be prepared in consultation with the City-County Planning Commission. The Project Plan must include the following:

- 1. A summary or copy of the Financial Feasibility Study (this document).
- 2. A reference to the District Plan for the District.
- 3. A description and map of the area to be redeveloped.
- 4. The Relocation Assistance Plan.
- 5. A detailed description of all buildings and facilities proposed to be constructed or improved.
- 6. Any other information the City deems necessary to advise the general public of the intent of the Project Plan.

The Feasibility Study

The Financial Feasibility Study will show that a) the Project's benefits, tax increment revenue, and other available revenues under K.S.A. 12-1774(a)(1) are expected to exceed or be sufficient to pay for all Project costs as defined by K.S.A. 12-1773, including the payment of principal and interest of debt used to finance the redevelopment project; and b) the effect, if any, the redevelopment project costs will have on any outstanding special obligation bonds payable from the revenues described in K.S.A. 12-1774(a)(1)(D).

The City is currently considering the establishment of two projects, the South Project Area and the North Project Area ("the Projects", see Exhibit I). Establishment of the Projects is being considered to reimburse the Developer for eligible costs associated with the redevelopment of the South Project Area into a mixed-use hotel, apartment, and commercial building, and the redevelopment of the North Project Area into a mixed-use apartment and commercial building. The Developer is requesting reimbursement for eligible costs associated with site improvements and underground parking structures, for both Project Areas.

Overview

The Developer has requested that the City provide tax increment financing (TIF) assistance through pay-as-you-go financing for both Project Areas. The City will determine the total size of the financing based solely on the property and sales tax increment generated by the Projects (property and sales tax increment and inflationary property tax increment from properties within each of the Redevelopment Project boundaries).

In a separate but related matter, the Developer has also requested City authorization to establish a Transportation Development District to assist in financing the construction of the underground parking garage in the South Project Area through a specially levied sales tax. The boundaries of the proposed Transportation Development District will be only those occupied by the South project.

2. General Description of Tax Increment

Tax increment financing for the Project will use both property and sales tax revenues.

Tax increment financing involves the creation of an increment (increase over a base value) in the real estate taxes that are generated from a defined geographic area of a community. Upon establishment of a redevelopment district, the total assessed valuation of all taxable real estate within the district is determined. This valuation is referred to as the district's "Base Year Assessed Valuation." Property taxes attributable to the district's Base Year Assessed Valuation are annually collected and distributed by the county treasurer to the appropriate city, county, school district and all other applicable taxing jurisdictions in the same manner as other property taxes.

As new development occurs within the redevelopment district, the total assessed valuation of the district in any given year will presumably exceed its Base Year Assessed Valuation. Tax increment means that amount of real property taxes collected from real property located within the redevelopment district that is in excess of the amount of real property taxes which is collected from the base year assessed valuation. All tax increment is collected by the county and distributed to the city to be deposited in a "special fund."

Tax increment funds may only be used to pay for specified eligible project costs, including principal and interest on debt used, in whole or in part, to finance projects within a redevelopment district. Such debt includes notes, special obligation bonds, full faith and credit tax increment bonds, and other debt instruments. Tax increment also may be paid to a developer/owner over time as reimbursement for eligible costs incurred up-front. This payment mechanism is commonly referred to as pay-as-you-go financing and may include not only the principal amount of such costs but also all or a portion of the interest accrued thereon.

The City is responsible for determining the amount of sales taxes allocated to the Projects each year based on the Redevelopment Plan. The City intends to capture all sales taxes generated by the taxpayers doing business within the boundaries of the South Project Area attributable to the taxes levied by the City and the County. The City does not anticipate any additional sales taxes generated by properties within the North Project Area. If a substantial change occurs to the properties, additional unforeseen revenues may be generated.

Project Description 5

3. Project Descriptions

The South Project:

The 900 New Hampshire project (the "South Project Area") consists of 3 parcels of land located largely on the east side of New Hampshire Street, between East 9th Street and East 10th Street. The north parcel (900 New Hampshire), located on the southeast corner of E. 9th Street and New Hampshire Street, is proposed to be redeveloped into a mixed-use hotel, apartment and commercial project. This parcel is classified as commercial and has a statutory property classification rate of 25.0%. The developer has ownership of the site and will demolish any existing structures for the redevelopment.

The two additional parcels in the project are both exempt from taxation, with one parcel owned by the City, and the other by a non-profit entity. These parcels are included to allow for the funding of City expenses related to the potential acquisition of the non-profit owned parcel and the expansion of the existing City Arts Center. These parcels are projected to remain exempt from taxation for the duration of the proposed TIF District.

The total Base Year Assessed Valuation of the South Project Area as assessed in 2012 for taxes payable in 2012/2013, is estimated at \$62,227, based on the 2012 assessment (see Exhibit II for individual parcel details).

Based on development plans provided by the Developer, Springsted has estimated the South Project's total fair market value upon completion in 2014 (assessed January 1, 2015) at \$6,870,042, and the total assessed value at \$1,567,540. The property tax increment generated in any given year will be determined by the South Project's increase in Current Assessed Valuation over its Base Year Assessed Valuation (value as of January 1, 2012).

Based on projected sales activity provided by the Developer, Springsted has estimated the South Project's total taxable sales at \$5,047,966 by 2015. The sales tax increment generated in any given year will be determined by the City and be equal to the amount generated by the taxpayers doing business within the boundaries of the South Project Area.

Project Description 6

The North Project:

The North project (the "North Project Area") consists of 2 parcels of land located largely on the east side of New Hampshire Street, between East 8th Street and East 9th Street. The two parcels, located on the northeast corner of E. 9th Street and New Hampshire Street, are proposed to be redeveloped into a mixed-use apartment and commercial project. These parcels are classified as commercial and have a statutory property classification rate of 25.0%. The developer has ownership of the site and will demolish any existing structures for the redevelopment.

The total Base Year Assessed Valuation of the North Project Area as assessed in 2013 for taxes payable in 2013/2014, is estimated at \$250,000 (see Exhibit II for individual parcel details). While the Developer has purchased the two parcels in the North Project Area, at the time of the most recent assessment the parcels were owned by a gas utility. Therefore, the Developer's estimate of a Base Year Assessed Valuation of \$250,000 is used for the purposes of projecting TIF revenue.

Based on development plans provided by the Developer, Springsted has estimated the South Project's total fair market value upon completion in 2014 (assessed January 1, 2015) at \$17,042,639, and the total assessed value at \$2,229,903. The property tax increment generated in any given year will be determined by the South Project's increase in Current Assessed Valuation over its Base Year Assessed Valuation (as of January 1, 2013).

The Developer is not assuming any taxable sales generated in the North Project Area; however if substantial changes occur, additional unforeseen revenues may be generated.

4. Projected Revenues (Benefits)

Tax Increment Revenue

Increased Assessed Value

The City has the ability to use up to 100% of the property tax increment generated by the Project based on its increase in Current Assessed Valuation over its Base Year Assessed Valuation, as is illustrated below for the Projects at full assessment in 2015.

	South Project	
Projected Total		
Fair Market		Projected Total
Value		Assessed Value
(1/1/2015)	<u>Class/Rate</u>	(1/1/2015)
\$5,759,147	CU/25.00%	1,439,787
\$1,110,895	RES/11.50%	127,753
\$9,030,690	EQ/0.0%	<u>0</u>
	Original Assessed Value	(62,227)
	Increased Assessed Value	1,505,313
	North Project	
Projected Total		
Fair Market		Projected Total
Value		Assessed Value
(1/1/2015)	Class/Rate	(1/1/2015)
\$2,000,000	CU/25.00%	500,000
\$15,042,639	RES/11.50%	1,729,903
	Original Assessed Value	(250,000)
	Increased Assessed Value	1,979,903

The Developer estimates that the Total Assessed Value of the Project will increase at approximately 2.0% annually over the life of the Projects. Exhibit II (Assumptions Report) details many of the assumptions used in the projection of values and tax increments for both Projects. Column 4 in Exhibit III (Projected Property and Sales Tax Increment & TDD) shows the projected Increased Assessed Valuation of each Project over its maximum duration.

Property Tax Rates

In order to determine the amount of tax increment generated by the Projects in any given year, the Increased Assessed Value of the Project must be multiplied by the sum of the tax rates for all TIF-applicable tax authorities for that year.

For taxes levied in 2010 and payable in 2010/2011, this total TIF-applicable rate is 103.823 mills. We assume this rate remains fixed through-out the term of the District.

<u>Jurisdiction</u>	TIF Eligible Mill Rate (2010/2011)
City of Lawrence	28.612
Douglas County	35.773
497 Lawrence S/D	39.438
Total	103.823

Projected Property Tax Increment

The projected tax increment generated for each of the Projects over a 20-year period is shown in column 10 of Exhibit III (Projected Property and Sales Tax Increment & TDD). If the South project is approved by the City in October, 2012, the Project would be eligible to receive increment in 2014/2015 through the first-half 2032/2033 collection. No public hearing date has been set for the North project, but collections are projected through the first-half 2032/2033 collection. The tax increment projections are based on Base Year assessed valuations, increased assessed valuations, and tax rates as previously discussed. It is assumed in all years of the report that 100% of property taxes are paid when due. The total property tax increments projected for the South Project are \$3,389,654; total property tax increments projected for the North Project are \$4,430,765. The cumulative amount of property tax increments projected for the entire District is \$7,820,419.

Projected Sales Tax Increment

The South Project is also eligible to receive sales tax generated within the District. The City currently levies a 1.55% sales tax and the County also levies a 1% sales tax. The City intends to collect all City and County sales taxes generated by taxpayers doing business in the South Project area, to pay for redevelopment project costs, including the payment of debt service. The County will need to separately approve the collection of the sales tax revenue for the South Project.

The Developer projects initial year annual sales of \$5,579,209 from the hotel and commercial uses. Springsted projects that up to 30% of the hotel portion of the sale revenue may be exempt from taxation per Kansas Statute. Therefore, the estimated annual taxable sales are decreased to \$5,047,966.

Based on a 2.55% applicable sales tax rate (City and County) the stabilized annual sales tax revenue projected is \$128,723. The Developer expects total and taxable sales to increase by 2.0% annually for the term of the project resulting in total projected sales tax revenue over the term of the Project of

\$2,820,622 (see column 9 of Exhibit III – Projected Property and Sales Tax Increment & TDD for further details).

The combination of property and sales tax increment projected for the South Project area over the 20-year period starting from approval is estimated to be \$6,210,276. The total property and sales tax increment generated for the entire District is \$10,641,041.

Projected TDD Sales Tax Revenues

As stated earlier, the Developer is requesting the establishment of a Transportation Development District, for the South Project Area, which would impose a 1.0% sales tax to defer eligible project costs. The revenue projected from the sales tax is estimated at \$1,178,224 over the maximum 22-year collection period.

Developer Revenue

The Developer will fund the total anticipated cost of the combined private developments of \$44,897,960 up front. The expected funding will be comprised of \$33,673,469 of private debt and \$11,224,491 of equity.

City Administration

At this time, the City does not anticipate retaining tax increment for administrative and capital expenditures outside of the Project.

5. Projected Expenditures (Costs)

Based on current projections, the Developer estimates the total cost for the South Project site improvements are \$845,287 and an additional \$2,507,472 for the underground parking. The Developer will finance these South Area Project costs of \$3,352,759, and request reimbursement from TIF/TDD revenue, including interest expense. The Developer is seeking reimbursement for interest expenses on their financing of this amount, at an interest rate of 5.5%; which equates to an approximate interest expense of \$2,058,529. The total projected private expenditures in the South Project area are \$5,411,288 including the estimated interest expense.

Additionally, the City is anticipating reimbursing project costs incurred in the development of the existing parking garage of \$850,000 as well as a \$900,000 for the Lawrence Arts Commons. This brings the total project costs to be funded from TIF/TDD revenue in the South Project Area to \$7,161,288.

The projected total TIF/TDD revenue of \$7,388,499 generated in the South Project Area is sufficient to cover this total cost of \$7,161,288. The funding of the \$850,000 of costs incurred in the development of the existing parking garage, will be required to come from the TDD revenue generated by the South Project Area. The South Project Area TDD revenue projection totals \$1,178,224, which will be used first to fund the \$850,000 City project cost, with any remaining TDD revenue available for the reimbursement of Developer TDD eligible costs. The City anticipates at a minimum 5% of annual South Project Area TIF revenue will be dedicated to repayment of the \$900,000 Lawrence Arts Commons project costs.

If South Project Area revenues are received at a greater rate than currently project, the amount of interest expense incurred in reimbursing the Developer will be reduced due to the shorter repayment period. For the purposes of estimating the total increment cost, we have assumed an amortization for the term of the projected revenues at the Developer's requested interest rate of 5.5%.

The Developer estimates the total cost of the North Project site improvements are \$800,000 and an additional \$2,639,400 for the underground parking. The Developer will finance these North Area Project costs of \$3,439,400, and request reimbursement from TIF revenue, including interest expense. The Developer is seeking reimbursement for interest expenses on their financing of this amount, at an interest rate of 5.5%; which equates to an approximate interest expense of \$2,111,725. The total projected private expenditures in the North Project Area are \$5,551,125 including the estimated interest expense.

However, the projected North Area TIF revenue is insufficient to cover this total cost and the Developer will only be reimbursed up to the revenue collected during the statutory term of the Project. There will be no obligation on the part

of the City to contribute any shortfalls required neither to finance the total \$3,439,400 construction cost nor to reimburse for interest expenditures.

Based on current projections, the City has the ability to expend a maximum of \$4,430,765 in North Project Area property and sales tax increment to assist the Project. The Developer has requested the City pledge property tax increment generated from the North Project Area to reimburse them for the total cost of the public infrastructure improvements and construction of the parking garage estimated at a total \$3,439,400 cost, plus interest expense.

The City proposes to execute a Redevelopment Agreement outlining a pledge of 100% of the property tax increment generated by the North Project Area, up to an amount necessary to reimburse the Developer for \$3,439,400 of construction costs, plus interest expense. The pledge will continue until 2033, the North Project Area's required termination date.

Although the City does not anticipate issuing tax increment bonds, if a request is made, the City will not pledge its full faith and credit (general obligation) to the payment of any such tax increment bonds.

Conclusions 12

6. Conclusions

South Project Area Conclusions

The Act requires that the Financial Feasibility Study demonstrate that a Project's benefits and other available revenues are expected to equal or exceed all Project costs.

The project benefits can be described in two forms: a) the amount of total revenues and other contributions received over the 20 year term of the Project; and b) the amount of project costs which can be financed by the revenues received over the applicable term. This second category represents the amount of bonds issued supported by the future revenues plus the other financial contributions.

The South Project Area Costs are here defined as the TIF/TDD eligible expenditures budgeted to complete the South Project and are estimated to total \$7,161,288, including estimated interest expenditures.

As to the total future revenues and other contributions, the available TIF revenues of the South Project through the first-half 2032/2033 collection are expected to be \$6,210,276, and the available TDD revenues of the Project through 2035 are expected to be \$1,178,224 (combined revenue of \$7,388,499).

The total South Project Area Costs to be funded are \$7,161,288, including interest costs over the statutory period, which the estimated South Project Area TIF/TDD revenues exceed. Given the assumptions and representations of various parties to the process, this feasibility study concludes that the South Area Project benefits, which include projected TIF/TDD revenue are sufficient to pay the South Area Project costs.

The Act also requires a determination of the effect the redevelopment project will have on any outstanding bonds supported by local transient guest and local sales and use taxes. The proposed South Area Redevelopment Project does not currently generate any sale or use taxes and therefore the approval of the collection of sales taxes within the Project area does not have any effect on any outstanding obligations.

Conclusions 13

North Project Area Conclusions

The Act requires that the Financial Feasibility Study demonstrate that a Project's benefits and other available revenues are expected to equal or exceed all Project costs.

The project benefits can be described in two forms: a) the amount of total revenues and other contributions received over the 20 year term of the Project; and b) the amount of project costs which can be financed by the revenues received over the applicable term. This second category represents the amount of bonds issued supported by the future revenues plus the other financial contributions.

The North Project Area Costs are here defined as the TIF eligible expenditures budgeted to complete the North Project and are estimated to total \$5,551,125, plus interest expenditures.

As to the total future revenues and other contributions, the available TIF revenues of the North Project Area through the first-half 2032/2033 collection are expected to be \$4,430,765. The Developer is requesting \$3,439,400, plus interest over the statutory period. The revenue is sufficient to reimburse the total North Area project costs, exclusive of interest reimbursement. Repayment of the total North Area Project Costs, and the estimated interest reimbursement of \$2,111,725, would require a Developer contribution of \$1,120,360 to complete the site improvements and parking garage, including financing costs related to debt issued to initially construct the project.

Given the assumptions and representations of the various parties to the process, this feasibility study concludes that the North Area Project benefits which include projected TIF revenue and Developer contributions of at least \$1,120,360 are sufficient to pay the project costs.

The Act also requires a determination of the effect the redevelopment project will have on any outstanding bonds supported by local transient guest and local sales and use taxes. The proposed North Area Redevelopment Project does not currently generate any sale or use taxes and therefore the approval of the collection of sales taxes within the Project area does not have any effect on any outstanding obligations.

EXHIBIT I MAP OF PROPOSED REDEVELOPMENT DISTRICT & PROJECTS

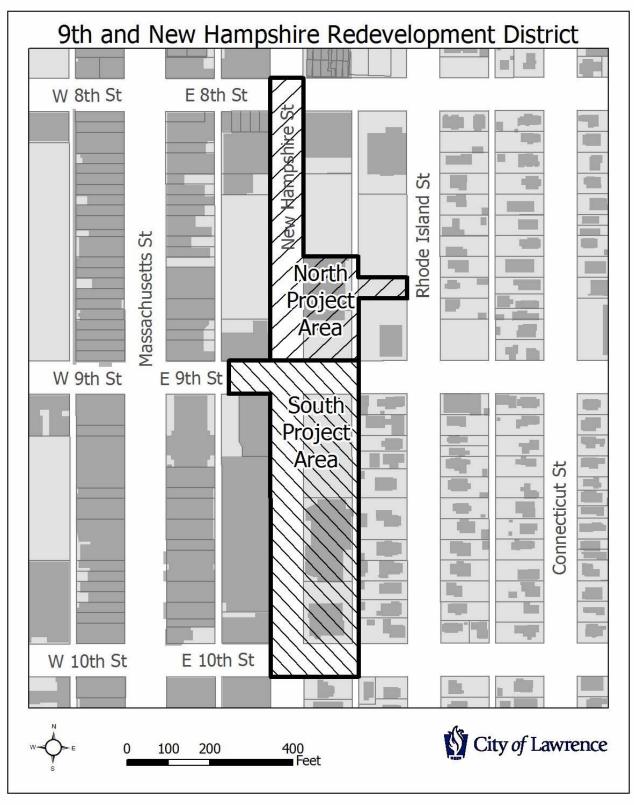


Exhibit IITIF District and Redevelopment Project Area Assumptions

Exhibit II – Page 1 of 7

City of Lawrence, Kansas Redevelopment Tax Increment Financing District South Project Area

Total 1.500	TIF Applicable	
1.500		
	0.000	
35.773	35.773	
28.612	28.612	
27.738	27.738	
20.000	0.000	
11.700	11.700	
125.323	103.823	
	Assume fixed rate	
2.00%		
2.00%		
	28.612 27.738 20.000 11.700 125.323	28.612 28.612 27.738 27.738 20.000 0.000 11.700 11.700 125.323 103.823 Assume fixed rate

Exhibit II - Page 2 of 7

City of Lawrence, Kansas Redevelopment Tax Increment Financing District North Project Area

Original Assessed Value (1/1/12)		250,000	
		TIF	
2010/11 Mill Rates	Total	Applicable	
State of Kansas	1.500	0.000	
Douglas County	35.773	35.773	
City of Lawrence	28.612	28.612	
497 Lawrence S/D	27.738	27.738	
497 Lawrence S/D-Gen	20.000	0.000	
497 Lawrence S/D-Bond	11.700	11.700	
Total	125.323	103.823	
		Assume fixed rate	
Property TIF Inflation Rate:	2 00%		

Property TIF Inflation Rate: 2.00%

Sales Tax Inflation Rate: NA

Exhibit II - Page 3 of 7

City of Lawrence, Kansas Redevelopment Tax Increment Financing District South Project Area

Assess 2007

Property			2	012 Appraised			2012 Assessed		
Owner	Address	Parcel ID	Land	Building	Total	Land	Building	Total	Class
9-10 LLC	900 New Hampshire	023-079-31-0-20-18-002.00-0	518,560	-	518,560	-	62,227	62,227	VU
City of Lawrence	940 New Hampshire	023-079-31-0-20-18-006.01-0	388,580	7,900,940	8,289,520	-	-	-	EQ
Salvation Army	946 New Hampshire	023-079-31-0-20-18-010.00-0	371,250	369,920	741,170	-	-	-	EQ
Totals			1,278,390	8,270,860	9,549,250	-	62,227	62,227	
		Estimated Assess 2012 Values	1,278,390	8,270,860	9,549,250	-	62,227	62,227	
		(Base Year of Redevelopment TIF I	District)	Tota	l Appraised Valu	ne	Total	Assessed Val	ue

Exhibit II - Page 4 of 7

City of Lawrence, Kansas Redevelopment Tax Increment Financing District North Project Area

Assess 2007

Property			20	12 Appraised	1)	2	012 Assessed		
Owner	Address	Parcel ID	Land	Building	Total	Land	Building	Total	Class
9-10 LLC	100 E 9th Street	023-079-31-0-20-15-006.00-0	1,000,000	-	1,000,000	250,000	-	250,000	CU
9-10 LLC	100 E 9th Street	023-079-31-0-20-15-008.00-0							
Totals			1,000,000	-	1,000,000	250,000	-	250,000	
		Estimated Assess 2012 Values	1,000,000	-	1,000,000	250,000	-	250,000	
		(Base Year of Redevelopment TIF	District)	Tota	al Appraised Valu	ie	Total	Assessed Valu	ue

¹⁾ Market value assumption provided by Developer. Will need to work with County to finalize market value as property is converted from gas utility.

Exhibit II - Page 5 of 7

City of Lawrence, Kansas Redevelopment Tax Increment Financing District South Project Area

Property Tax Increment

Base and Current Values Base - Assess January 1, 2012 Est. Base - Assess January 1, 2012	Appraised 9,549,250 9,549,250	Assessed 62,227 62,227			
Assessment Rate:	25.00%	11.50%	25.00%	25.00%	
Project Components	Hotel Units 81 rooms	Apartment Units 8 units	Retail Uses	Parking Uses	<u>Total</u> 89
Estimated Square Footage Estimated Appraised Value per Unit/SF 1)	41,194 \$49,383	7,130 \$138,862	14,131 \$124	included in NA	62,455
Total Appraised Value Total Assessed Value	4,000,000 1,000,000	1,110,895 127,753	1,759,147 439,787	included in included in	6,870,042 1,567,540
New Development Appraised January 1, 2013 January 1, 2014 January 1, 2015	Hotel Units 0% 85% 100%	Apartment Units 0% 85% 100%	Retail Uses 0% 85% 100%	<u>Parking Uses</u> NA NA NA	
					Total
Estimated Appraised Value January 1, 2013 January 1, 2014 January 1, 2015	Hotel Units 0 3,400,000 4,000,000	Apartment Units 0 944,261 1,110,895	Retail Uses 0 1,495,275 1,759,147	Parking Uses included in included in included in	Appraised 0 5,839,536 6,870,042
Estimated Assessed Value January 1, 2013 January 1, 2014 January 1, 2015	Hotel Units 0 850,000 1,000,000	Apartment Units 0 108,590 127,753	Retail Uses 0 373,819 439,787	Parking Uses included in included in included in	Total <u>Assessed</u> 0 1,332,409 1,567,540
Tax Increment	Total	Original	Captured		
Assess 2013/Distrib 2014 Assess 2014/Distrib 2015 Assess 2015/Distrib 2016	Assessed 62,227 1,332,409 1,567,540	<u>Assessed</u> 62,227 62,227 62,227	Assessed 0 1,270,182 1,505,313		

NOTES:

¹⁾ For estimating the hotel value we used the Developer's assumption of \$4,000,000. For the apartment and retail uses we have estimated the value based on cap rates 7.0% and 7.5% respectively.

Exhibit II - Page 6of 7

City of Lawrence, Kansas Redevelopment Tax Increment Financing District North Project Area

Property Tax Increment

Base and Current Values	<u>Appraised</u>	Assessed		
Base - Assess January 1, 2012	1,000,000	250,000		
Est. Base - Assess January 1, 2012	1,000,000	250,000		
Assessment Rate:	11.50%	25.00%		
Project Components	Apartment Units	Commercial Uses	Parking Uses	<u>Total</u> 114
Estimated Square Footage	106,500	22,500	included in	129,000
Estimated Appraised Value per Unit/SF 1)	\$131,953	\$89	NA	125,000
Total Appraised Value	15,042,639	2,000,000	included in	17,042,639
Total Assessed Value	1,729,903	500,000	included in	2,229,903
Total Assessed Value	1,729,903	500,000	included in	2,229,903
New Development Appraised ²⁾	Apartment Units	Commercial Uses	Parking Uses	
January 1, 2013	0%	0%	NA	
January 1, 2014	50%	50%	NA	
January 1, 2015	100%	100%	NA	
•				
				Total
				i Otai
Estimated Appraised Value	Apartment Units	Commercial Uses	Parking Uses	<u>Appraised</u>
January 1, 2013	0	0	Parking Uses included in	Appraised 0
January 1, 2013 January 1, 2014	7,521,320	1,000,000	included in included in	<u>Appraised</u> 0 8,521,320
January 1, 2013	0	0	included in	Appraised 0
January 1, 2013 January 1, 2014	7,521,320	1,000,000	included in included in	<u>Appraised</u> 0 8,521,320
January 1, 2013 January 1, 2014	7,521,320 15,042,639	0 1,000,000 2,000,000	included in included in included in	Appraised 0 8,521,320 17,042,639 Total
January 1, 2013 January 1, 2014 January 1, 2015 Estimated Assessed Value	7,521,320	1,000,000	included in included in	Appraised 0 8,521,320 17,042,639
January 1, 2013 January 1, 2014 January 1, 2015 Estimated Assessed Value January 1, 2013	7,521,320 15,042,639 Apartment Units 0	0 1,000,000 2,000,000 <u>Commercial Uses</u> 0	included in included in included in Parking Uses	Appraised 0 8,521,320 17,042,639 Total Assessed 0
January 1, 2013 January 1, 2014 January 1, 2015 Estimated Assessed Value	7,521,320 15,042,639 Apartment Units	0 1,000,000 2,000,000 <u>Commercial Uses</u>	included in included in included in included in Parking Uses included in	Appraised 0 8,521,320 17,042,639 Total Assessed
January 1, 2013 January 1, 2014 January 1, 2015 Estimated Assessed Value January 1, 2013 January 1, 2014	7,521,320 15,042,639 Apartment Units 0 864,952	0 1,000,000 2,000,000 <u>Commercial Uses</u> 0 250,000	included in included in included in included in Parking Uses included in included in	Appraised 0 8,521,320 17,042,639 Total Assessed 0 1,114,952
January 1, 2013 January 1, 2014 January 1, 2015 Estimated Assessed Value January 1, 2013 January 1, 2014	7,521,320 15,042,639 Apartment Units 0 864,952	0 1,000,000 2,000,000 <u>Commercial Uses</u> 0 250,000	included in included in included in included in Parking Uses included in included in	Appraised 0 8,521,320 17,042,639 Total Assessed 0 1,114,952
January 1, 2013 January 1, 2014 January 1, 2015 Estimated Assessed Value January 1, 2013 January 1, 2014 January 1, 2015	0 7,521,320 15,042,639 Apartment Units 0 864,952 1,729,903	0 1,000,000 2,000,000 Commercial Uses 0 250,000 500,000	included in	Appraised 0 8,521,320 17,042,639 Total Assessed 0 1,114,952
January 1, 2013 January 1, 2014 January 1, 2015 Estimated Assessed Value January 1, 2013 January 1, 2014 January 1, 2015 Tax Increment Assess 2013/Distrib 2014	0 7,521,320 15,042,639 Apartment Units 0 864,952 1,729,903 Total	0 1,000,000 2,000,000 <u>Commercial Uses</u> 0 250,000 500,000 Original	included in included in included in Parking Uses included in included in included in Captured	Appraised 0 8,521,320 17,042,639 Total Assessed 0 1,114,952
January 1, 2013 January 1, 2014 January 1, 2015 Estimated Assessed Value January 1, 2013 January 1, 2014 January 1, 2015 Tax Increment	0 7,521,320 15,042,639 Apartment Units 0 864,952 1,729,903 Total Assessed	0 1,000,000 2,000,000 Commercial Uses 0 250,000 500,000 Original Assessed	included in included in included in included in Parking Uses included in included in included in Captured Assessed	Appraised 0 8,521,320 17,042,639 Total Assessed 0 1,114,952
January 1, 2013 January 1, 2014 January 1, 2015 Estimated Assessed Value January 1, 2013 January 1, 2014 January 1, 2015 Tax Increment Assess 2013/Distrib 2014	0 7,521,320 15,042,639 Apartment Units 0 864,952 1,729,903 Total Assessed 250,000	0 1,000,000 2,000,000 Commercial Uses 0 250,000 500,000 Original Assessed 250,000	included in included in included in included in Parking Uses included in included in included in Captured Assessed 0	Appraised 0 8,521,320 17,042,639 Total Assessed 0 1,114,952

NOTES:

¹⁾ For estimating the hotel value we used the Developer's assumption of \$2,000,000 for the bank portion, and a 7.5% cap rate for the remaining commercial portion. For the apartment we have estimated the value based on a cap rate of 7.0%.

²⁾ Assumes project construction begins in 2013, with 50% constructed in 2013, and remaining portion completed in 2014. This assumption should be discussed further.

Exhibit II - Page 7 of 7

City of Lawrence, Kansas Redevelopment Tax Increment Financing District South Project Area

Sales Tax Assumptions for Sales Tax Increment and Transportation Development District (TDD) Sales Tax

Base Information Existing Project Sales Taxes:	NA			Sales Tax Rates City of Lawrence Douglas County Total TIF Sales Tax TDD	1.55% <u>1.00%</u> 2.55% 1.00%
Project Information	Hotel Units	Apartment Units	Retail Uses	Parking Uses	<u>Total</u>
Estimated Annual Sales: 1)	1,770,809	NA	3,808,400	inc. in hotel	5,579,209
Locally Taxable Portion of Retail Sales: 2)	70.00%	NA	100.00%	inc. in hotel	
Estimated Taxable Sales:	1,239,566	NA	3,808,400	inc. in hotel	5,047,966
Estimated TIF Sales Tax Rate: 3)	2.55%	NA	2.55%	inc. in hotel	
Estimated TDD Sales Tax Rate:	1.00%	NA	1.00%	inc. in hotel	
Estimated Annual TIF Sales Tax Collections:	31,609	NA	97,114	inc. in hotel	128,723
(at stabilized occupancy and sales) Estimated Annual TDD Revenues: (at stabilized occupancy and sales)	17,708	NA	38,084	inc. in hotel	55,792
Sales Tax Collections:	Estimated % of Total	Estimated Taxable Sales	TIF Sales Tax	TDD Sales Tax	
Taxes collected in 2013	0.00%	0	0	0	
Taxes collected in 2014 3)	50.00%	2,523,983	64,362	27,896	
Taxes collected in 2015	100.00%	5,047,966	128,723	55,792	
Taxes collected in 2016	100.00%	5,047,966	128,723	55,792	

NOTES:

¹⁾ We have used the numbers presented by the Developer for total revenue from sales.

²⁾ We have assumed that only 70% of the hotel sales will be taxable because of the targeted audience of University/College entities which are exempt from sales tax if paid for by the University/College. This topic needs further discussion.

³⁾ We have assumed that the sales revenue is only 50% in the first year.

EXHIBIT III PROJECTED PROPERTY TAX AND SALES TAX INCREMENT & TDD

City of Lawrence, Kansas Redevelopment Tax Increment Financing District South Project Area Projected Property Tax and Sales Tax Increment & TDD

				0:: TIE	(3) - (4)	5	D	100%		5
T .F	Assess &	T D: . "	.	Original TIF	Increased	Projected	Projected	Projected	Projected	Projected
TIF	•		Total	Assessed	Assessed	Property Tax	Taxable	Sales Tax	Total	TDD
Year	Year	Year	Assessed (a)	Value	Value	Increment (b)	Sales (c)	Increment (d)	Increment	Revenue (e)
(1)	(2)	(3)	(4)	(5)	(6)	(7)	(8)	(9)	(10)	(11)
0	2012	2013	62,227	62,227	0	0	_	_	0	_
1	2013	2014	62,227	62,227	0	0	0	0	0	0
2	2014	2015	1,332,409	62,227	1,270,182	131,874	2,523,983	64,362	196,236	25,240
3	2015	2016	1,567,540	62,227	1,505,313	156,286	5,047,966	128,723	285,009	50,480
4	2016	2017	1,598,890	62,227	1,536,663	159,541	5,148,926	131,298	290,839	51,489
5	2017	2018	1,630,868	62,227	1,568,641	162,861	5,251,904	133,924	296,785	52,519
6	2018	2019	1,663,486	62,227	1,601,259	166,247	5,356,942	136,602	302,850	53,569
7	2019	2020	1,696,755	62,227	1,634,528	169,702	5,464,081	139,334	309,036	54,641
8	2020	2021	1,730,690	62,227	1,668,463	173,225	5,573,363	142,121	315,346	55,734
9	2021	2022	1,765,304	62,227	1,703,077	176,819	5,684,830	144,963	321,782	56,848
10	2022	2023	1,800,610	62,227	1,738,383	180,484	5,798,527	147,862	328,347	57,985
11	2023	2024	1,836,623	62,227	1,774,396	184,223	5,914,497	150,820	335,043	59,145
12	2024	2025	1,873,355	62,227	1,811,128	188,037	6,032,787	153,836	341,873	60,328
13	2025	2026	1,910,822	62,227	1,848,595	191,927	6,153,443	156,913	348,839	61,534
14	2026	2027	1,949,039	62,227	1,886,812	195,894	6,276,512	160,051	355,945	62,765
15	2027	2028	1,988,019	62,227	1,925,792	199,942	6,402,042	163,252	363,194	64,020
16	2028	2029	2,027,780	62,227	1,965,553	204,070	6,530,083	166,517	370,587	65,301
17	2029	2030	2,068,335	62,227	2,006,108	208,280	6,660,684	169,847	378,128	66,607
18	2030	2031	2,109,702	62,227	2,047,475	212,575	6,793,898	173,244	385,819	67,939
19	2031	2032	2,151,896	62,227	2,089,669	216,956	6,929,776	176,709	393,665	69,298
20	2032	2033	2,194,934	62,227	2,132,707	110,712	7,068,371	180,243	290,955	70,684
21	2033	2034	2,238,833	2,238,833	0	0	7,209,739	0	0	72,097
22	2034	2035	2,283,609	2,283,609	0	0	7,353,934	0	0	55,155
			2,200,000	2,200,000			7,000,001			
	Totals					\$3,389,654		\$2,820,622	\$6,210,276	\$1,178,224
									Total Revenue:	7,388,499

⁽a) Assumes 900 New Hampshrie TIF Project value will be assessed according to completion schedule on previous page, with inflation commencing in Levy Year 2016

⁽b) Assumes 100% collection of property taxes. Since TIF expenditures are limited to 20 years from City approval of Project estimated to occur October 2012, final collection would be first-half 2032 collection, distributed to City in January 2033. Assume 2010/2011 Mill Levy Rate held flat.

⁽c) Assumes 50% of sales are taxable in first year.

⁽d) Since TIF expenditures are limited to 20 years from City approval of Project estimated to occur in October 2012, revenue in assess 2032/pay 2033 is the first 9 months.

⁽e) Assumes collection of TDD sales tax revenue for maximum term allowed, with note issued in 2013, would mature 22 years later in 2034 (assume first six months of revenue in 2034)

City of Lawrence, Kansas Redevelopment Tax Increment Financing District North Project Area Projected Property Tax and Sales Tax Increment & TDD

TIF	Assess &	Tay Diatrib	Total	Original TIF	(3) - (4) Increased	Projected	Projected	Projected	Projected
TIF	,	Tax Distrib.	Total	Assessed	Assessed	Property Tax	Taxable	Sales Tax	Total
Year	Year	Year	Assessed (a)	Value	Value	Increment (b)	Sales (c)	Increment	Increment
<u>(1)</u>	(2) 2012	(3) 2013	(4)	(5)	(6)	(7)	(8)	(9)	(10) 0
4			250,000	250,000	•	•	0	0	•
1	2013	2014	250,000	250,000	0	0	0	0	0
2	2014	2015	1,114,952	250,000	864,952	89,802	0	0	89,802
3	2015	2016	2,229,903	250,000	1,979,903	205,560	0	0	205,560
4	2016	2017	2,274,502	250,000	2,024,502	210,190	0	0	210,190
5	2017	2018	2,319,992	250,000	2,069,992	214,913	0	0	214,913
6	2018	2019	2,366,391	250,000	2,116,391	219,730	0	0	219,730
7	2019	2020	2,413,719	250,000	2,163,719	224,644	0	0	224,644
8	2020	2021	2,461,994	250,000	2,211,994	229,656	0	0	229,656
9	2021	2022	2,511,234	250,000	2,261,234	234,768	0	0	234,768
10	2022	2023	2,561,458	250,000	2,311,458	239,983	0	0	239,983
11	2023	2024	2,612,687	250,000	2,362,687	245,301	0	0	245,301
12	2024	2025	2,664,941	250,000	2,414,941	250,726	0	0	250,726
13	2025	2026	2,718,240	250,000	2,468,240	256,260	0	0	256,260
14	2026	2027	2,772,605	250,000	2,522,605	261,904	0	0	261,904
15	2027	2028	2,828,057	250,000	2,578,057	267,662	0	0	267,662
16	2028	2029	2,884,618	250,000	2,634,618	273,534	0	0	273,534
17	2029	2030	2,942,310	250,000	2,692,310	279,524	0	0	279,524
18	2030	2031	3,001,156	250,000	2,751,156	285,633	0	0	285,633
19	2031	2032	3,061,180	250,000	2,811,180	291,865	0	0	291,865
20	2032	2033	3,122,403	250,000	2,872,403	149,111	0	0	149,111
	Totals					\$4,430,765		\$0	\$4,430,765

⁽a) Assumes North TIF Project value will be assessed according to completion schedule on previous page, with inflation commencing in Levy Year 2016

⁽b) Assumes 100% collection of property taxes. Since TIF expenditures are limited to 20 years from City approval of Project estimated to occur _____, 2012, final collection would be first-half 2032 collection, distributed to City in January 2033. Assume 2010/2011 Mill Levy Rate held flat.

⁽c) Assumes no sales generated by development

RESOLUTION NO. 12-33

A RESOLUTION AUTHORIZING DOUGLAS COUNTY, KANSAS TO PLEDGE THE COUNTY'S LOCAL SALES AND USE TAX TO THE CITY OF LAWRENCE TAX INCREMENT FINANCING DISTRICT AT NINTH AND NEW HAMPSHIRE; AND AUTHORIZING CERTAIN OTHER DOCUMENTS AND ACTIONS IN CONNECTION THEREWITH.

THE BOARD OF COUNTY COMMISSIONERS OF DOUGLAS COUNTY, KANSAS HAS FOUND AND DETERMINED:

- A. The City of Lawrence (the "City") has created a Redevelopment District in the City pursuant to Ordinance No. 8768 adopted by City Commission on July 24, 2012 for the area shown on **Exhibit A** attached hereto at 9th and New Hampshire in the City consisiting of a North Project Area and a South Project Area (collectively, the "Redevelopment District") purusant to the proviions of K.S.A. 12-1770 et seq., as amended (the "TIF Act"); and
- B. The Board of County Commissioners (the "Board") has been requested by the developer of the Redevelopment District to pledge the County sales and use tax to be generated in the Redevelopment District (the "County Sales Tax") for the payment of "redevelopment project costs" as defined in the TIF Act and as approved by the City pursuant to an approved "redevelopment project plan" in accordance with the TIF Act; and

NOW, THEREFORE, BE IT RESOLVED BY THE BOARD OF COUNTY COMMISSIONERS OF DOUGLAS COUNTY, KANSAS:

Section 1. Authorization of Pledge of County Sales Tax. The County hereby agrees to pledge the County Sales Tax to the repayment of redevelopment project costs for the Redevelopment District upon the City's approval of a redevelopment project plan for all or a portion of the Redevelopment District in accordance with the TIF Act.

Section 2. **County Sales Tax**. The County's expectation is that the City will track the amount of the County Sales Tax and notify the County of the County Sales Tax to be transferred to the City for deposit in the City's tax increment fund for the Redevelopment District, so that there is no administrative burden for tracking the County Sales Tax on the County.

Section 3. Further Authority. The officials, officers, agents and employees of the County are authorized and directed to take whatever action and execute whatever other documents or certificates as may be necessary or desirable to carry out the provisions of this resolution.

Section 4. Effective Date. This resolution shall take effect after its adoption by the Board.

ADOPTED by the Board of County Commissioners of Douglas County, Kansas this 29th day of August, 2012.



BOARD OF COUNTY COMMISSIONERS OF DOUGLAS COUNTY, KANSAS

Mike Gaughan, Chairman

Nancy Thellman, Member

Jim Flory, Member

Attest:

Jameson D. Shew, County Clerk

CERTIFICATE OF COPY

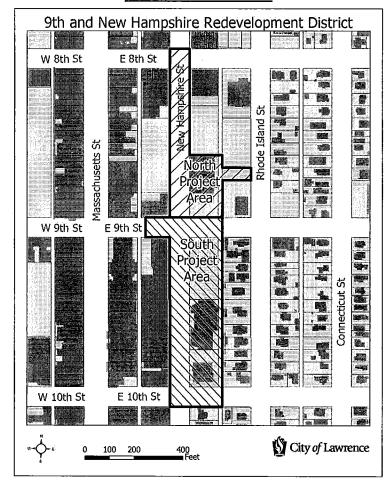
I hereby certify that the attached copy is a true and correct copy of Resolution No. <u>/2.33</u> of the Board of County Commissioners of Douglas County, Kansas, and that the signed original of such resolution is on file in my office.



Jameson D. Shew, County Clerk

EXHIBIT A

MAP OF REDEVELOPMENT DISTRICT AND PROJECT AREA



EXCERPT OF MINUTES OF A MEETING OF THE BOARD OF COUNTY COMMISSIONERS OF DOUGLAS COUNTY, KANSAS HELD ON AUGUST 29, 2012

The Board of County Commissioners (the "Board") Douglas County, Kansas, met in regular session at the usual meeting place in Lawrence, Kansas, at 6:35 p.m., the following members being present and participating, to-wit: Mike Gaughan, Nancy Thellman and Jim Flory

Absent: 0
The Chairman declared that a quorum was present and called the meeting to order.

(Other Proceedings)
Thereupon, there was presented for consideration a resolution entitled:
A RESOLUTION AUTHORIZING DOUGLAS COUNTY, KANSAS TO PLEDGE THE COUNTY'S LOCAL RETAIL SALES AND USE TAX TO THE CITY OF LAWRENCE TAX INCREMENT FINANCING DISTRICT AT NINTH NEW HAMPSHIRE; AND AUTHORIZING CERTAIN OTHER DOCUMENTS AND ACTIONS IN CONNECTION THEREWITH.
Thereupon, Commissioner Flory moved that said resolution be adopted. The motion was seconded by Commissioner Thellman. Said resolution was duly read and considered, and upon being put, the motion for the adoption of said resolution was carried by the vote of the Board, the vote being as follows:
Aye:3
Nay:0

Thereupon, the Chairman declared said resolution duly adopted and the resolution was then duly

numbered Resolution No. 12-33 and was signed by the Board.

(Other Proceedings)

CERTIFICATE

I certify that the foregoing Excerpt of Minutes is a true and correct excerpt of the proceedings of the Board of County Commissioners of Douglas County, Kansas held on the date stated therein, and that the official minutes of such proceedings are on file in my office.





Springsted Incorporated 380 Jackson Street, Suite 300 Saint Paul, MN 55101-2887

Tel: 651-223-3000 Fax: 651-223-3002 www.springsted.com

MEMORANDUM

TO: Diane Stoddard, Assistant City Manager

Britt Crum-Cano, Economic Development Coordinator

FROM: Tony Schertler, Senior Vice-President

Tom Denaway, Analyst

DATE: September 26, 2012

SUBJECT: 900 New Hampshire Project – Addendum to Project Feasibility Analysis

At the request of the City, Springsted reviewed updated TIF and TDD projections for the 900 New Hampshire project in order to verify that the project continues to satisfy the Financial Feasibility requirement. The Developer of the project has provided an updated project plan with a number of revisions to the proposed composition of the building. Originally, the proposed development was to include 81 hotel rooms, 11 apartment buildings, first floor retail space and lobby, and a rooftop restaurant and pool area. The revised build-out of the project does not contemplate a change to the project footprint or scope, but assumes a slightly different composition of building components.

The proposed project changes:

- Elimination of rooftop restaurant and pool area; replaced with three condominium units on top floor
- Elimination of projected rental apartments; replaced with 11 additional hotel rooms bringing total project to
 92-hotel rooms
- Conversion of approximately 350 square feet of first floor lobby space to retail use, and the inclusion of a first floor pool area

The change in the project composition will result in differing TIF and TDD revenues from those originally published in the Redevelopment Project Feasibility Study dated June 27, 2012. The Financial Feasibility Study must show that a) the Project's benefits, tax increment revenue, and other available revenues under K.S.A. 12-1774(a)(1) are expected to exceed or be sufficient to pay for all Project costs as defined by K.S.A. 12-1773, including the payment of principal and interest of debt used to finance the redevelopment project; and b) the effect, if any, the redevelopment project costs will have on any outstanding special obligation bonds payable from the revenues described in K.S.A. 12-1774(a)(1)(D).

City of Lawrence, Kansas September 26, 2012 Page 2

In reviewing the updated projections prepared by the Developer, Springsted has determined that the project changes will likely have a minimal impact on the overall feasibility of the project.

Based on the Developer's projections, the revised project should result in increased property tax increment of \$4,906 annually, offset by decreased annual sales tax increment of \$15,713 and \$6,162 in annual TDD revenue. Overall, the adjusted project is expected to result in an annual decrease in total TIF and TDD revenue of \$16,969. This is an approximately 5% decrease from the stabilized annual revenue projected in the original Feasibility Study.

Overall, the projected TIF and TDD revenue will be reduced by the project alterations largely due to the decrease in taxable sales due to the elimination of the restaurant. In the event that actual project revenues are lower than the actual project costs funded, the difference will be made up by the Developer either through: the contribution of additional funds to fill the gap, or a reduction in the amount of interest reimbursement paid on the Developer's pay as you go note. Therefore, in consultation with the City's Bond Counsel, it is our belief that the revised project scope will not adversely affect project feasibility due to scale of the decrease in revenues and the additional remedies outlined above.

Additionally, as a result of the changes, an increase in non-TIF captured Transient Guest Tax (TGT) will be generated by the project, in comparison to the original projections. However, this is a non-TIF captured revenue source and therefore does not impact project feasibility.