
Complete Street Elements City of Lawrence



Summary Overview

3/27/2012

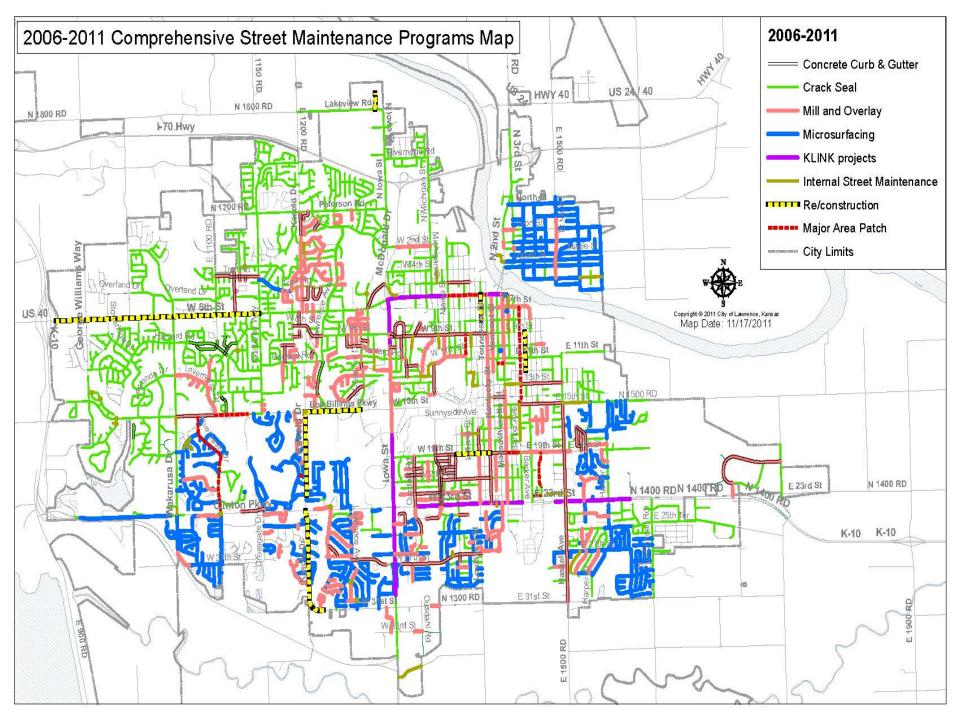
Presented by

Mark Thiel

Assistant Director Public Works

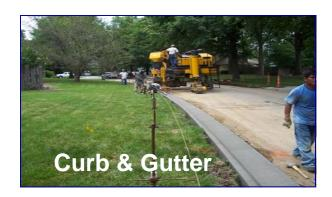
Complete Streets

- A practice in Lawrence for years
 - Bike friendly community
 - Tree USA City
 - Bicycle advisory board
 - Traffic Safety Commission
 - Stakeholder input
 - Others



Maintenance Programs Contracted









Maintenance ProgramsIn- House







Complete Streets Element Numbers

2011

- ADA Ramps 55 Ramps
- Bus Land / Stops
 - Bob Billings Park Way
 - 6th @ Maine and Michigan
- Taking Pedestrian Signal 6th and Mass
- ITS (Intelligent Transportation System)
- Bike Route Signage 431
 - Signed Bike Route 39 miles

- 5 miles GAP sidewalks
- Shared Use Paths 28 Miles
 - Clinton Parkway
 - Burroughs Creek Rail
 - Kasold
 - 6th St
- Bike Lanes / Shared Lanes
 - Bike Lanes 7 miles
 - Shared Lanes 3 Miles
 - Natural Surface Paths 13 miles
 - 9th, 15th, 19th
- Pedestrian Signals 8
 - Carmel Dr.
 - 7th & Rhode Island
 - West Campus Rd.
 - 9th St.
 - Harvard

Some Complete Street Elements "CIP" 2012

- 23rd St. Bridge
 - Sidewalks both sides, Connection to multi-use path, Trail head, Illuminated
- KLINK 6th St. (Bluff Dr. to Monterey Way)
 - Bus lane, Right turn lane at Kasold, Sidewalk SW corner Kasold and 6th
- Wakarusa
 - Bike Lanes, 6' Sidewalks both sides

Parks & Recreation Complete Streets Elements

DeVictor Park	Complete concrete trail at north end of park (\$15,000 will be reimbursed)
Youth Sports Complex	Repair and patch asphalt on roads and parking lots
SLT Trail	Replace section of trail that hold water
Peterson Road	Bike Path repairs east of Kasold

Centennial Park	Fix sidewalk / drive to east shelter
SLT Trail	Replace heaved and cracked section of trail near dam road
Naismith Valley Park	Repairs to trail
Centennial Park	Replace sidewalk along 9th street
McGrew Trail	Concrete sidewalk replacement along Inverness - north end of trail
Clinton Parkway Trail	Replace asphalt trail with 10' wide concrete
Burroughs Creek Trail	Install new 10' concrete trail
Master Street Tree Project	Plant trees in residential areas
Burroughs Creek Park	Landscaping for new park (spring & fall of 2010)

Parks & Recreation Complete Streets Elements

Centennial Park	Fix sidewalk / drive to east shelter
SLT Trail	Replace heaved and cracked section of trail near dam road
Naismith Valley Park	Repairs to trail
Centennial Park	Replace sidewalk along 9th street
McGrew Trail	Concrete sidewalk replacement along Inverness - north end of trail
Clinton Parkway Trail	Replace asphalt trail with 10' wide concrete
Burroughs Creek Trail	Install new 10' concrete trail
Master Street Tree Project	Plant trees in residential areas
Burroughs Creek Park	Landscaping for new park (spring & fall of 2010)

A Few Examples of Past Projects



19th Street Bike Lanes

Kasold (Trail to Peterson) Under-drains, Resurfacing, Re-stripping, Landscaped Medians





6th St. Turn Lane





Kasold & 31st St. Shared Use Path





Burroughs Creek Shared Use Path





Bicycle Access Point (Rhode Island and 7th St)





ADA Ramps - 12th St. lighted Pathway





Pedestrian Lights - 12th St. lighted Pathway



Before



After

Signalized Pedestrian Cross Walks – 12th at Tennessee and Kentucky





Traffic Calming – Speed Humps, West Campus Rd.








After

Turn Lanes – Kasold 31st to 23rd





Brick St Restoration – New York St

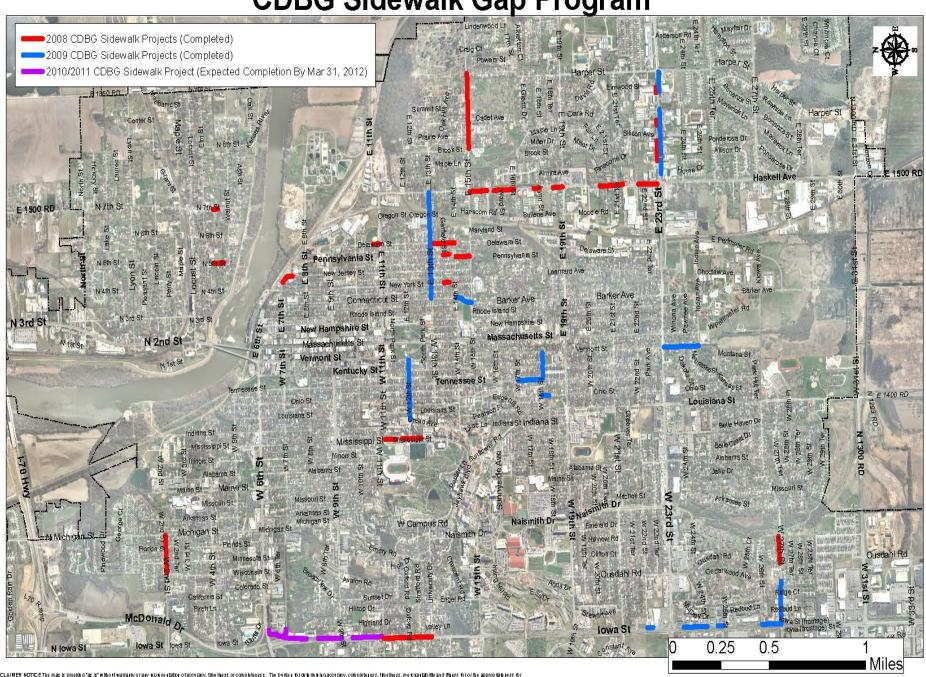




15th St. Recreation Path, Bike Lane (15th), & Speed Cushion



CDBG Sidewalk Gap Program



GAP Sidewalk Construction





ITS (Intelligent Transportation System)



Questions?

